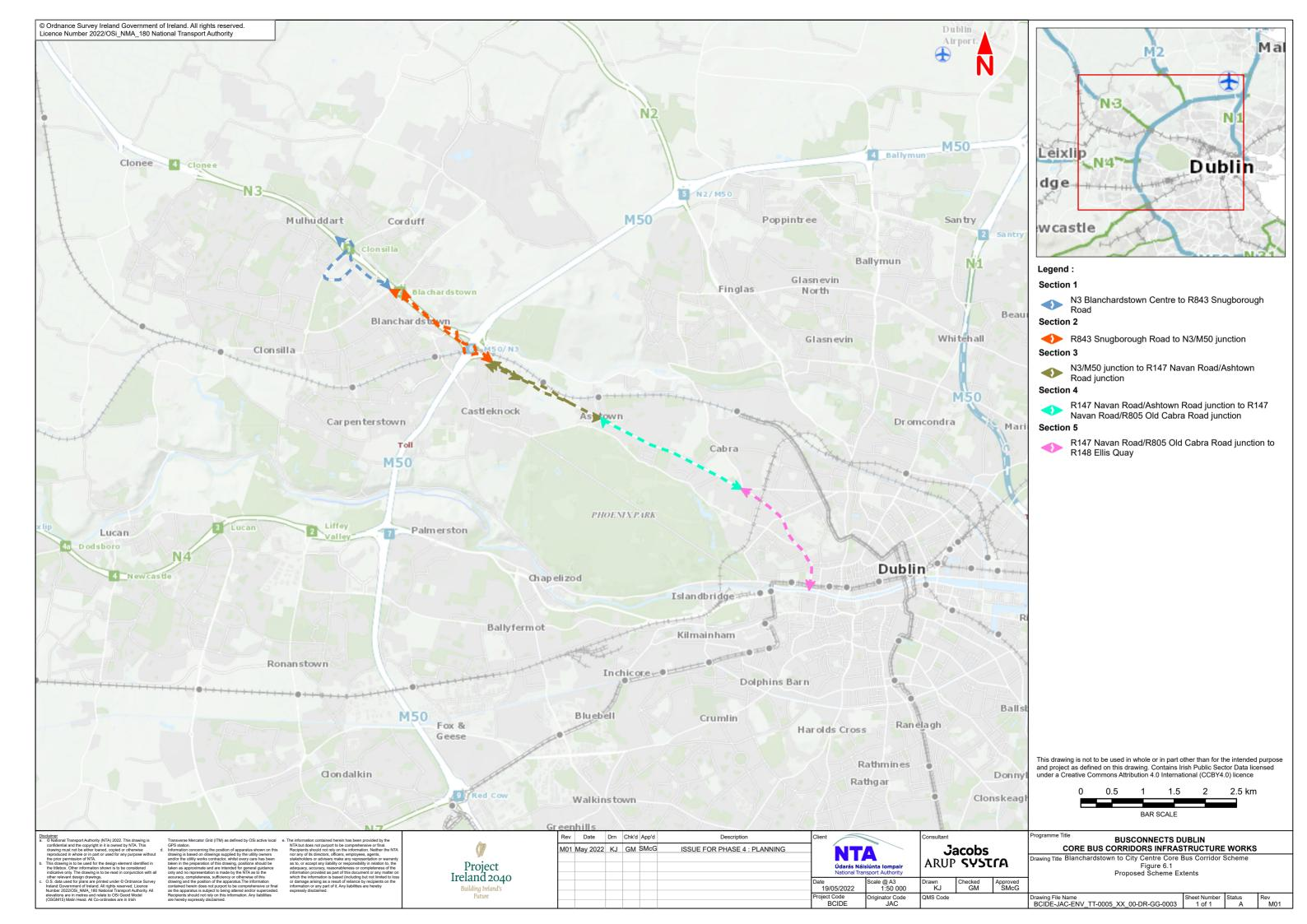



6.1 Proposed Scheme Extents



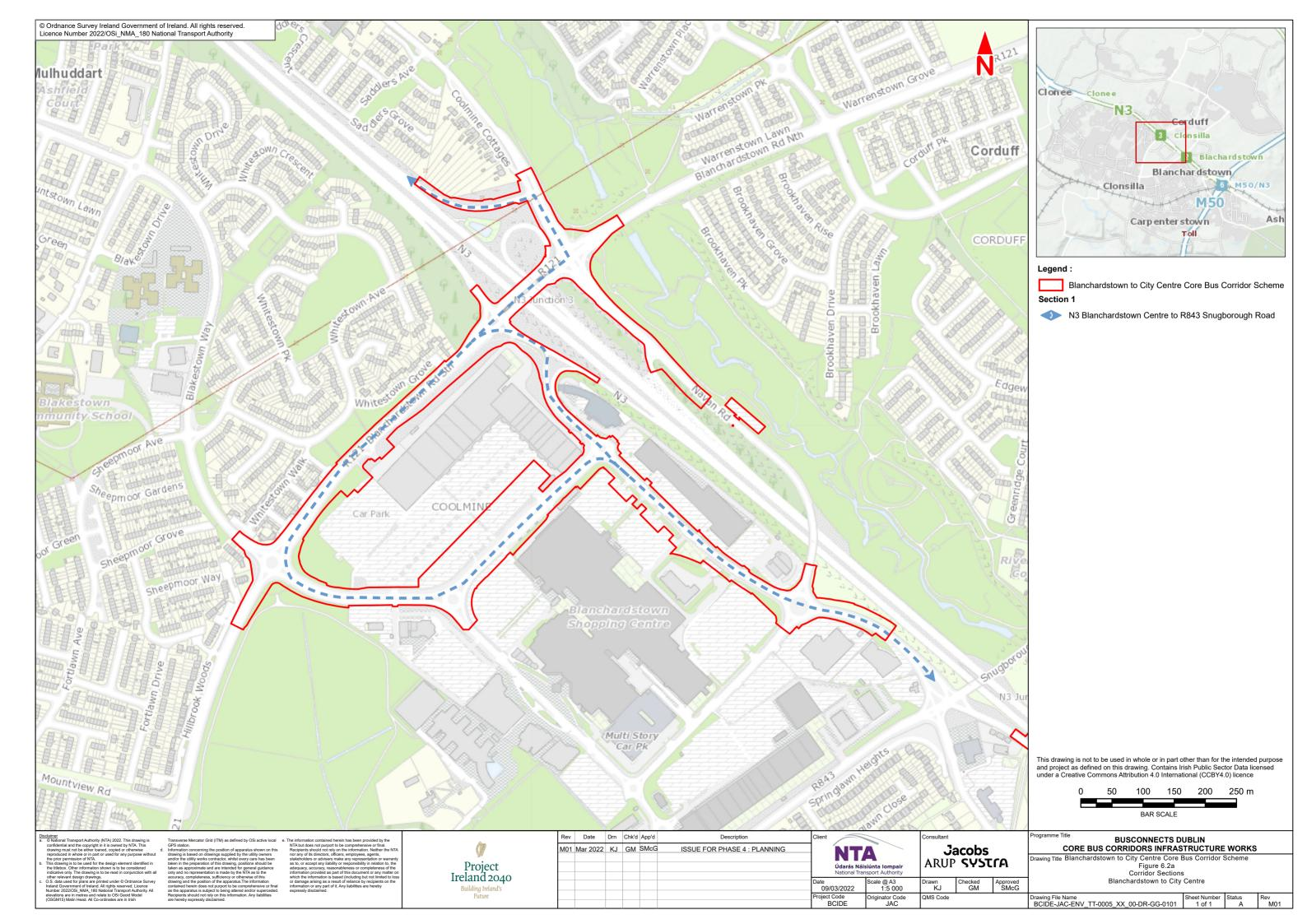





6.2a Corridor Sections



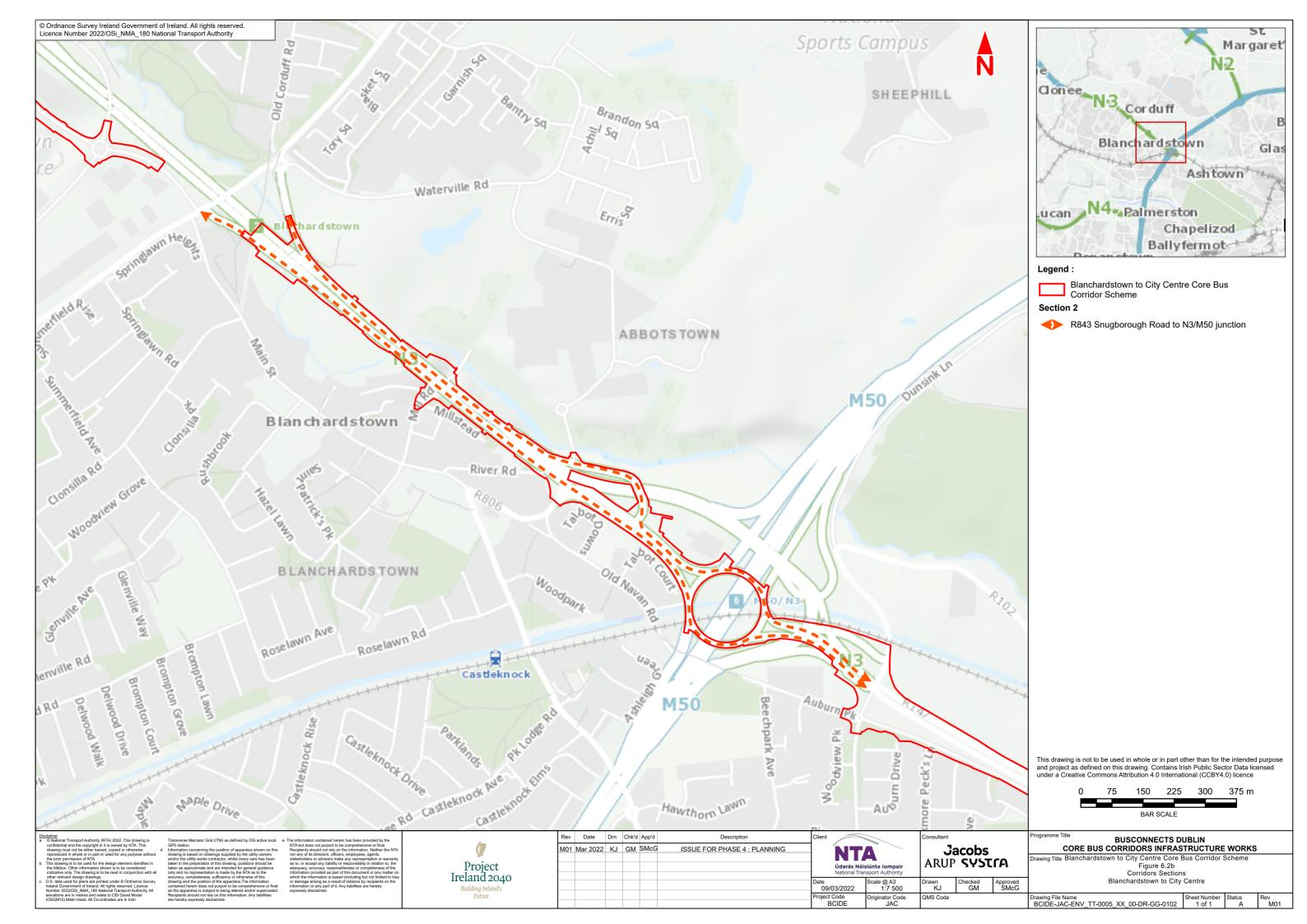




6.2bCorridor Sections



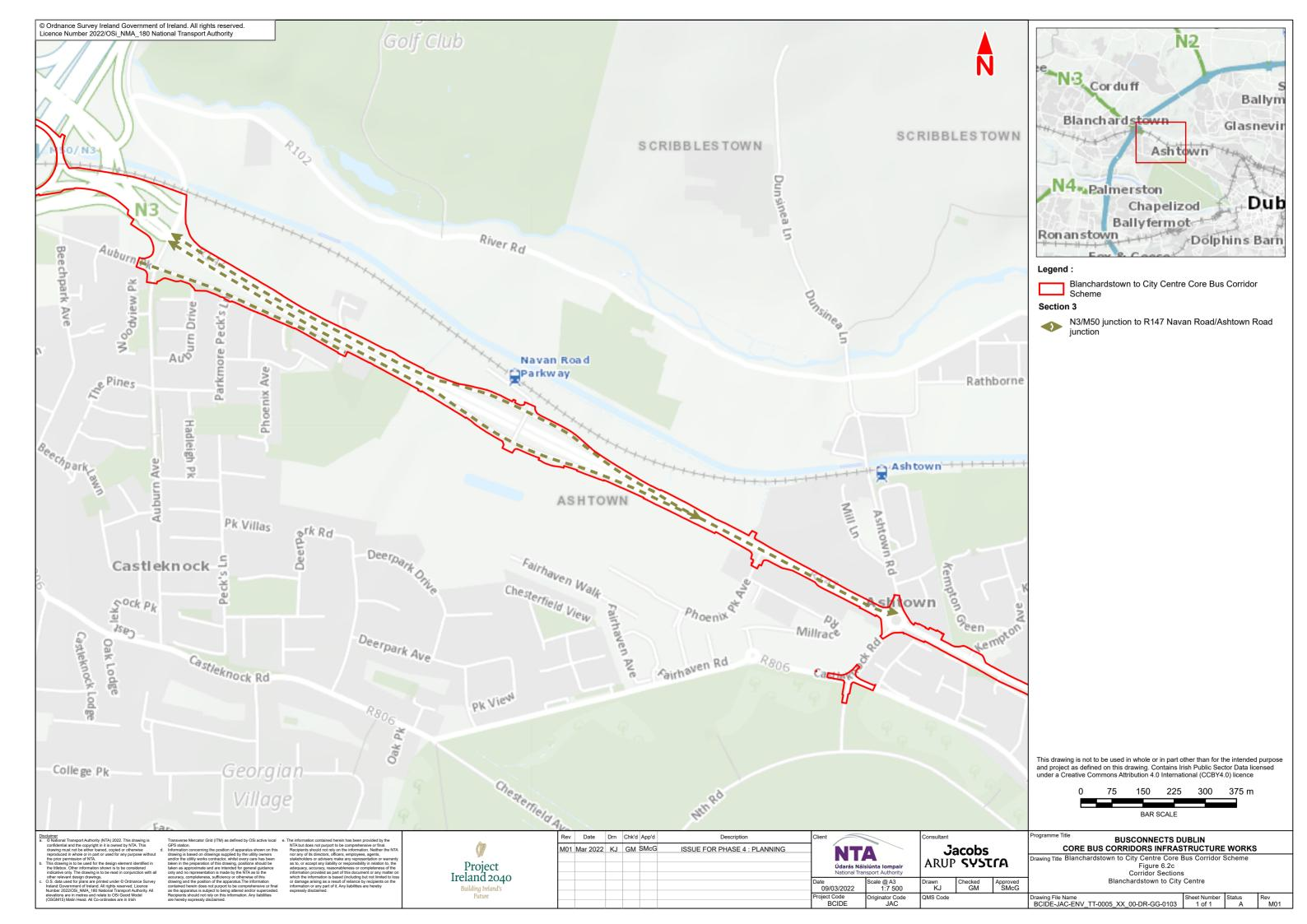




6.2c Corridor Sections



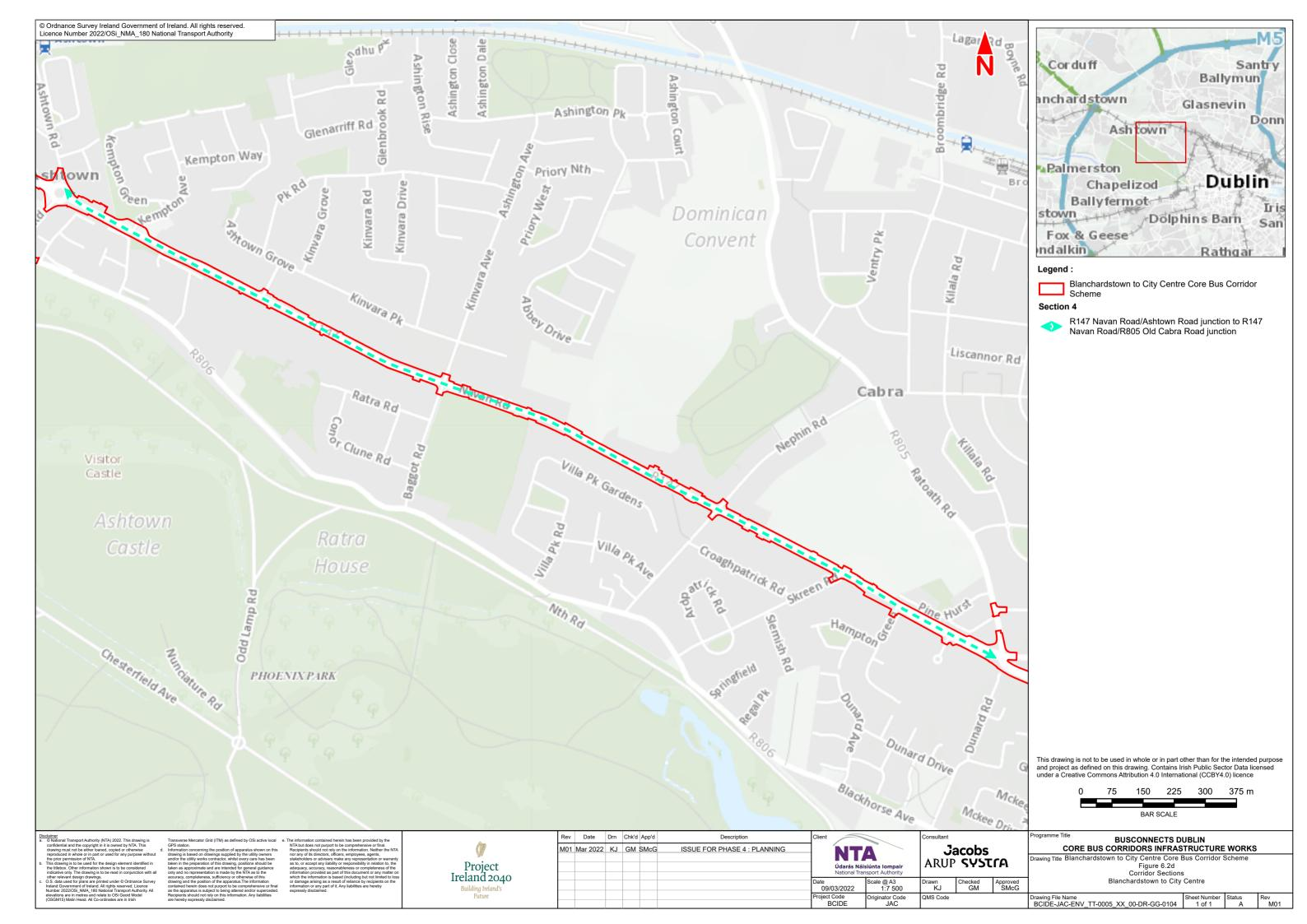





6.2dCorridor Sections



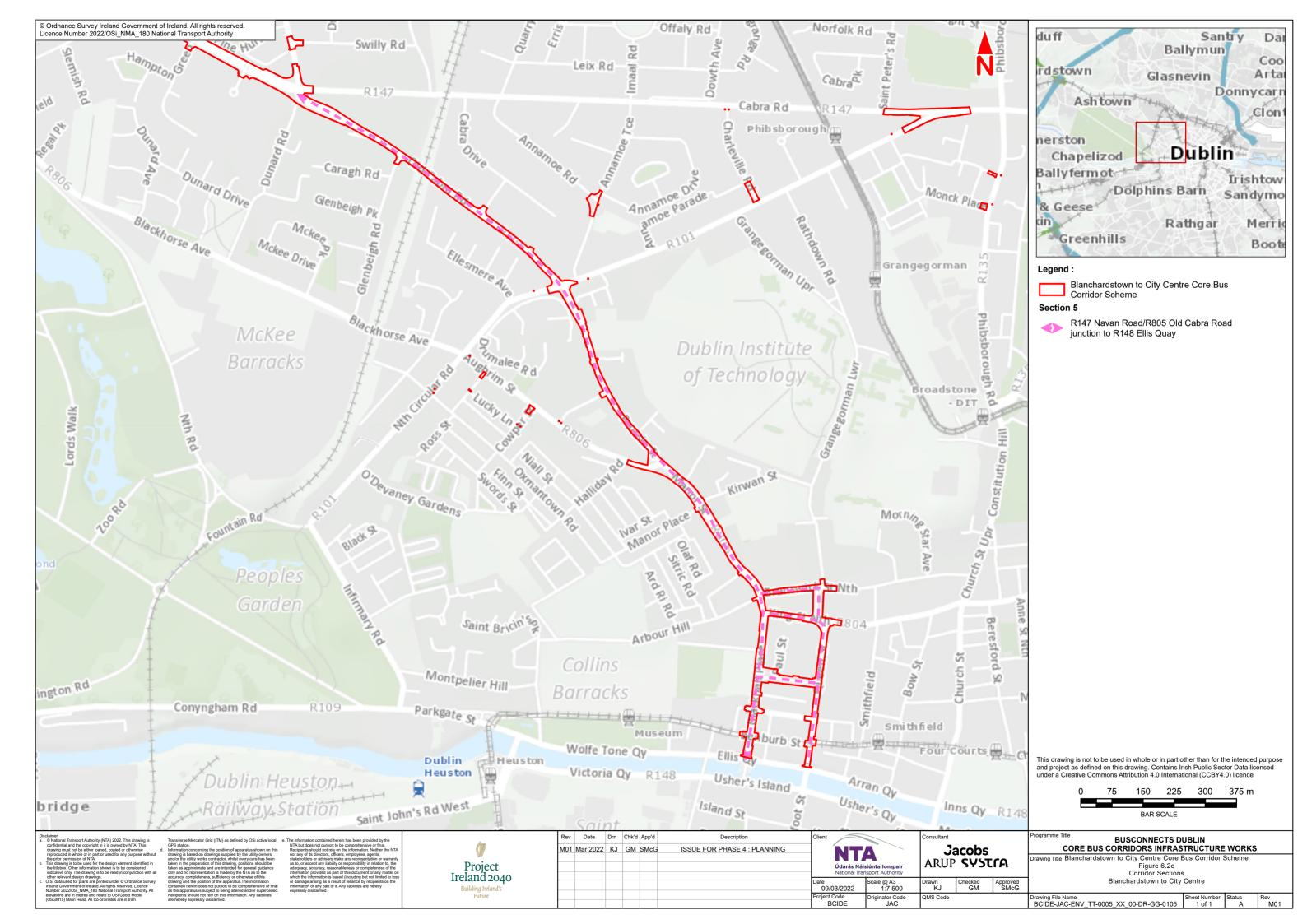




6.2e Corridor Sections



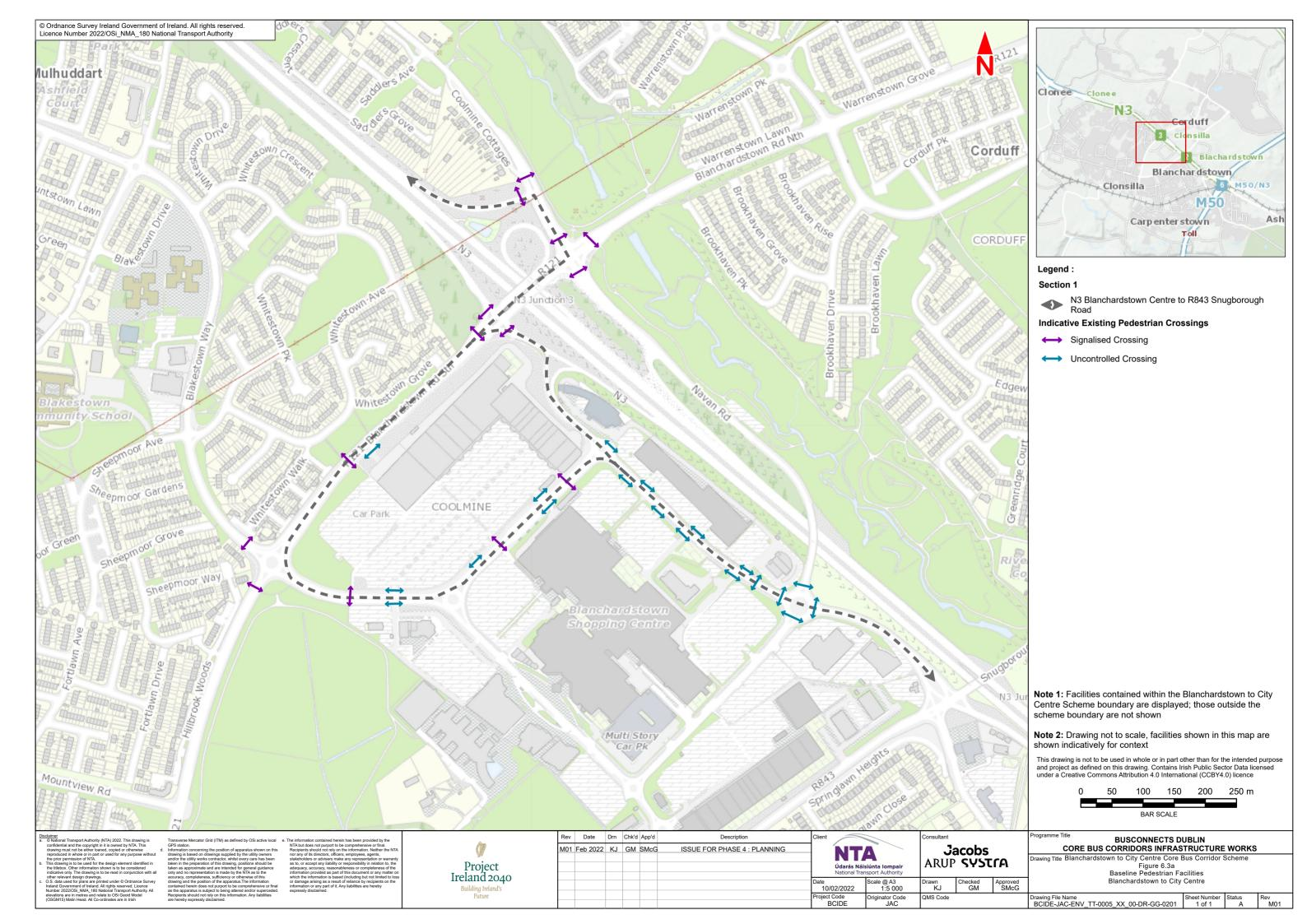





6.3aBaseline Pedestrian Facilities



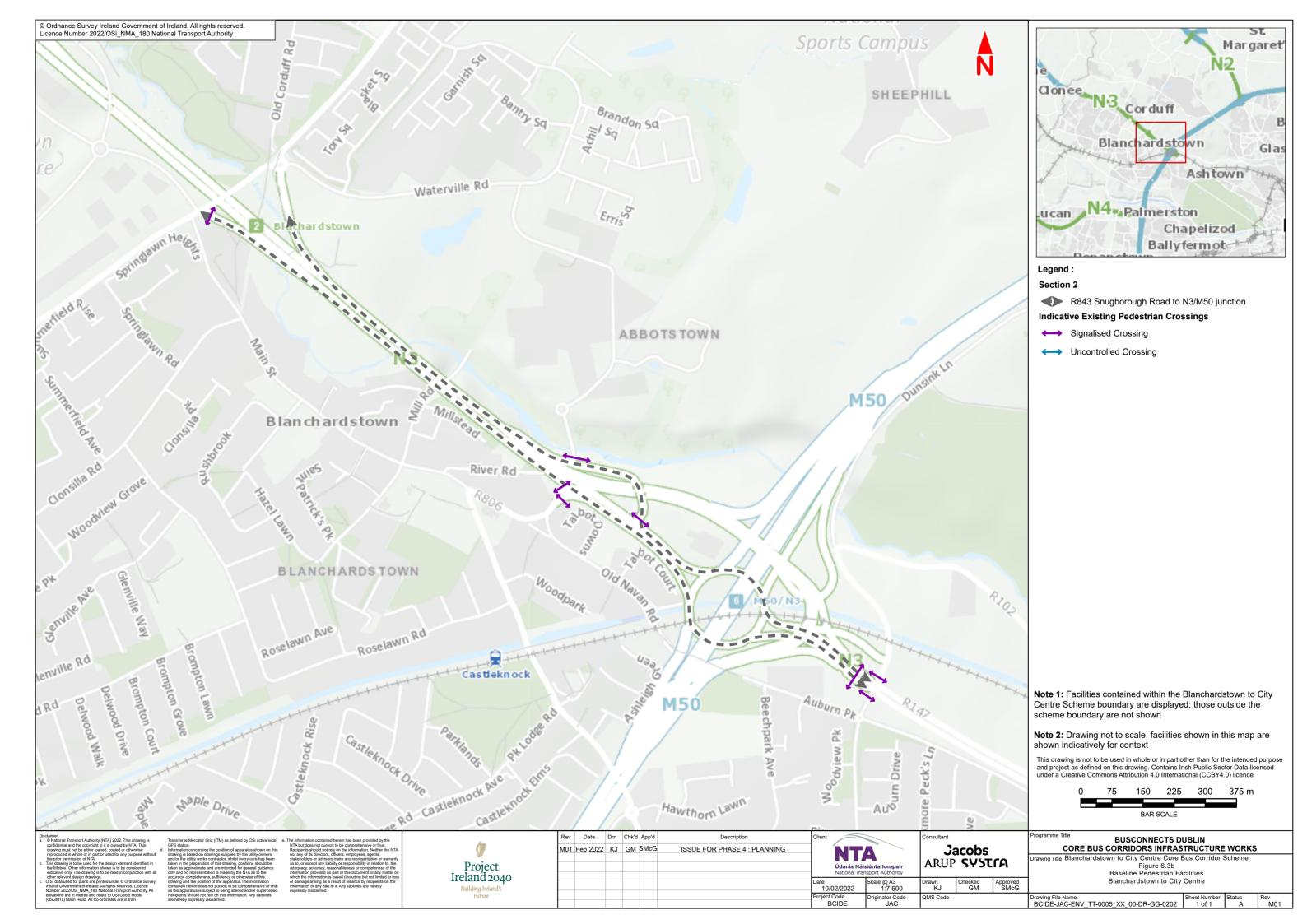




6.3bBaseline Pedestrian Facilities




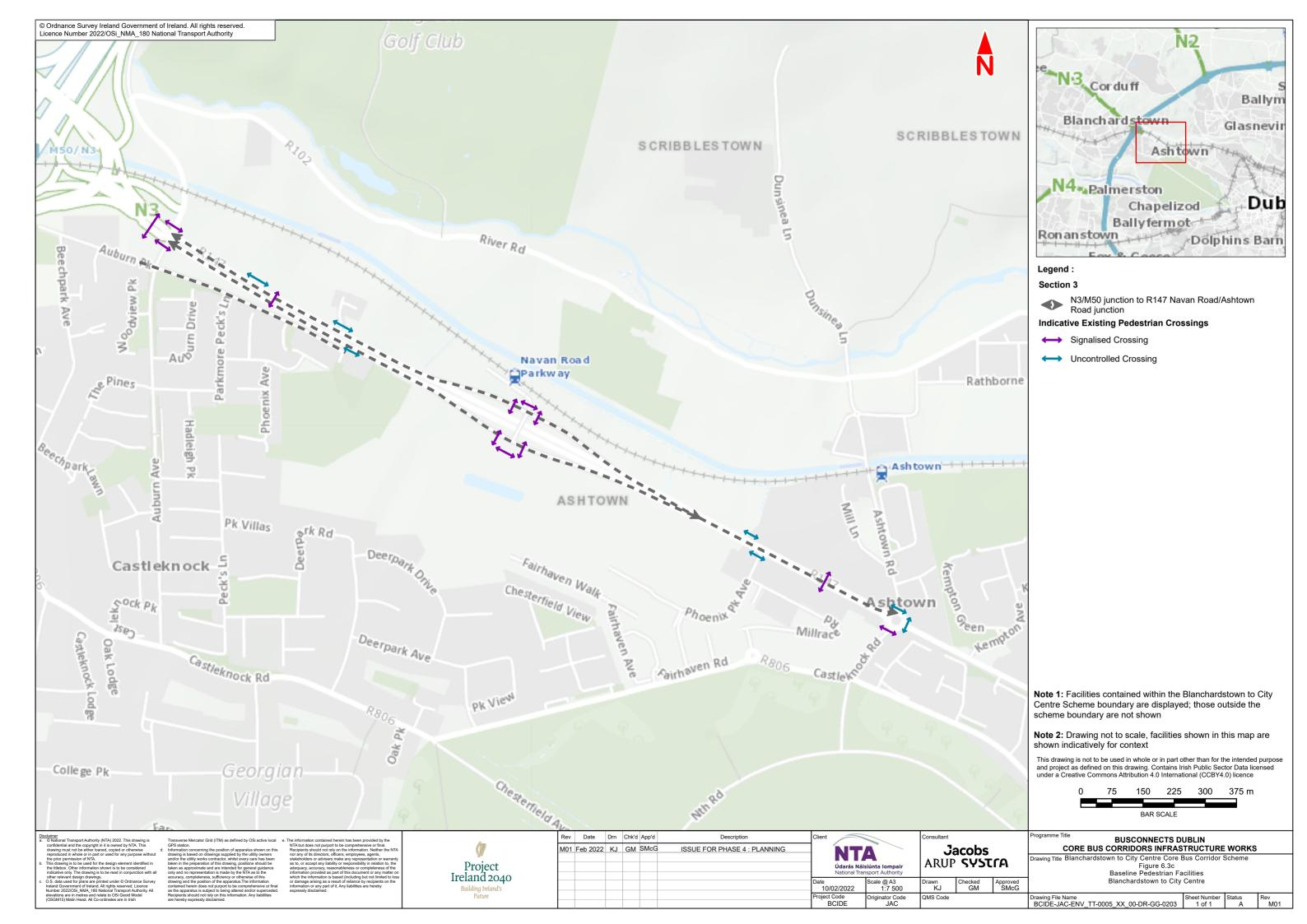




6.3cBaseline Pedestrian Facilities



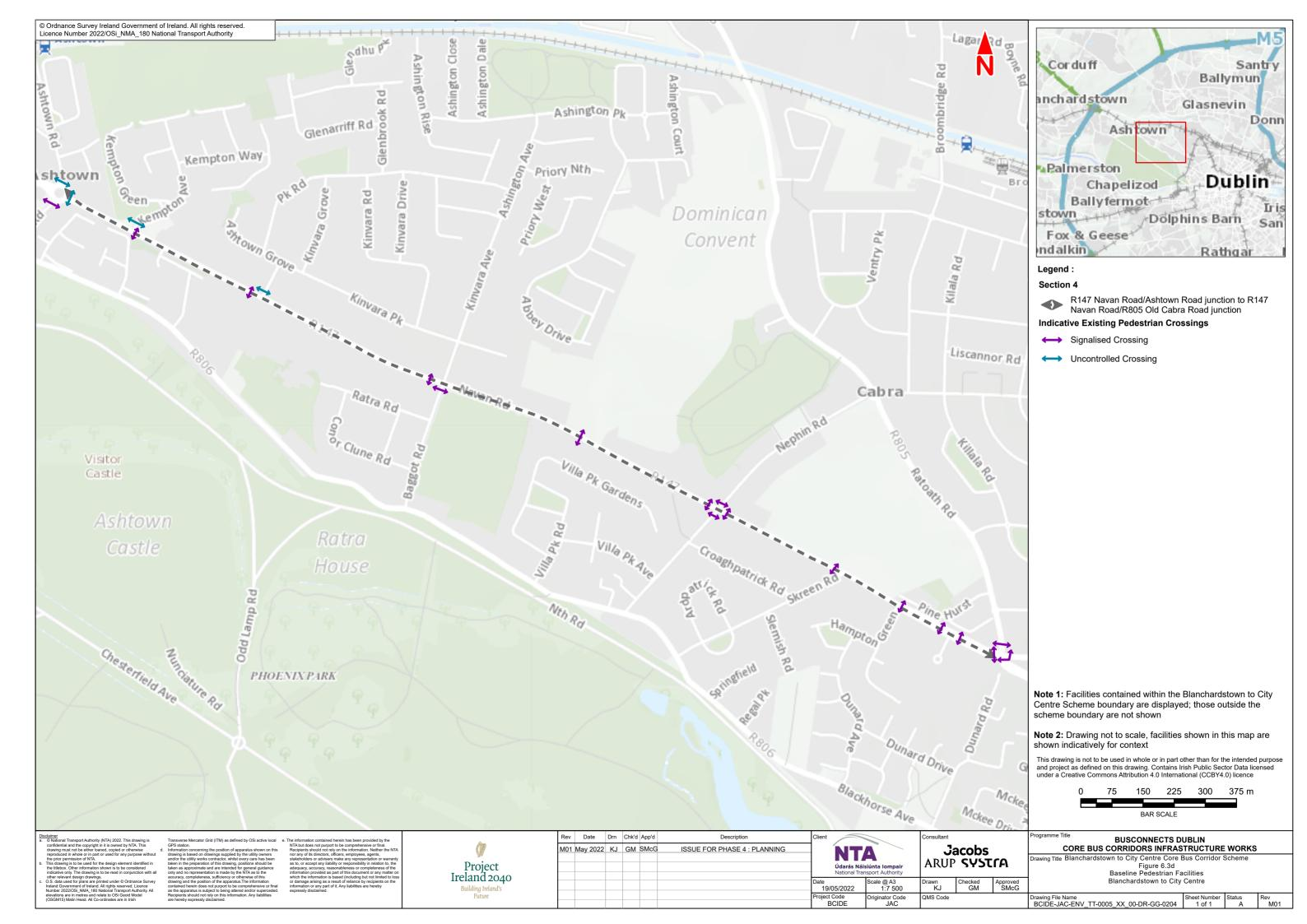





6.3dBaseline Pedestrian Facilities



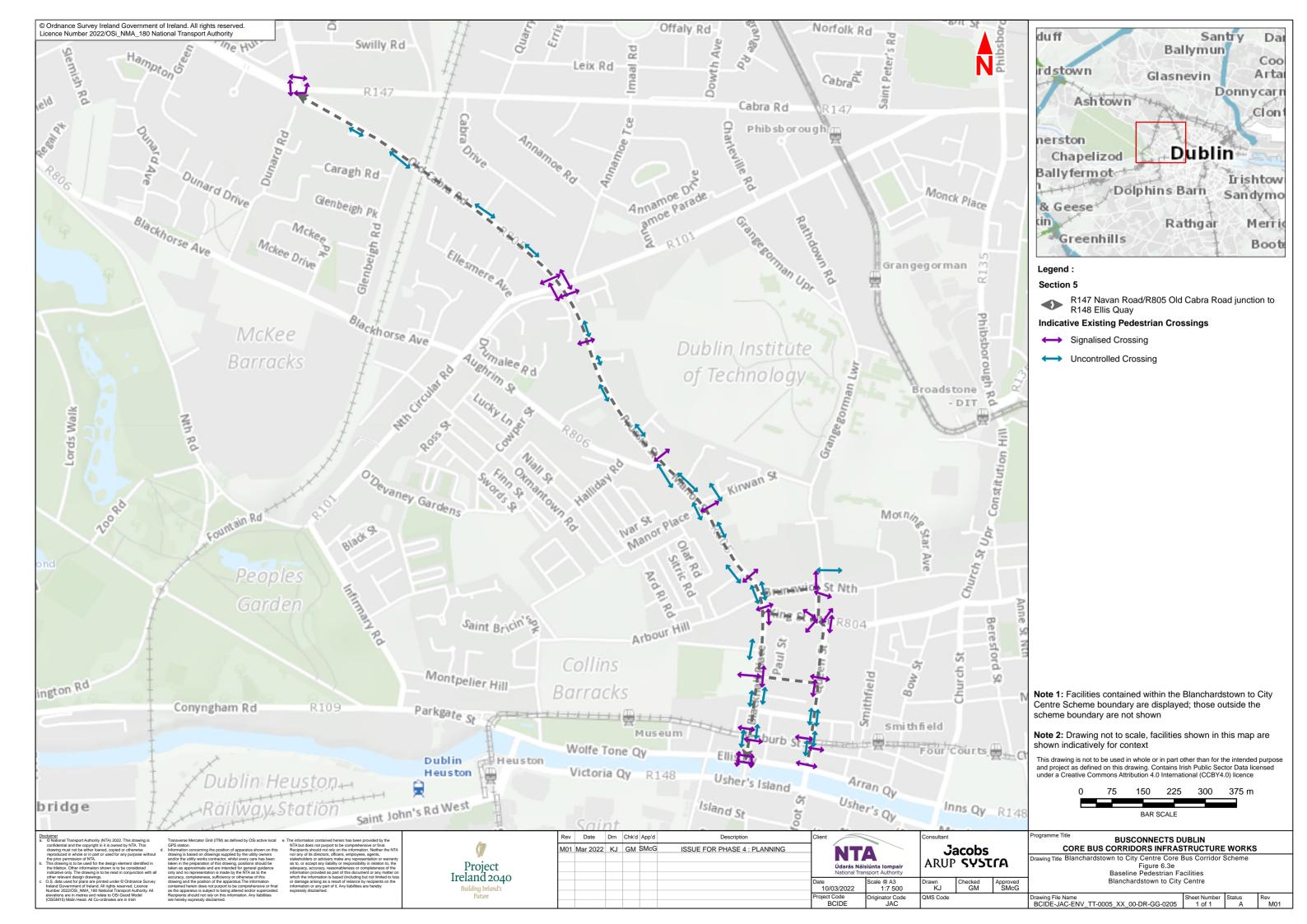





6.3eBaseline Pedestrian Facilities



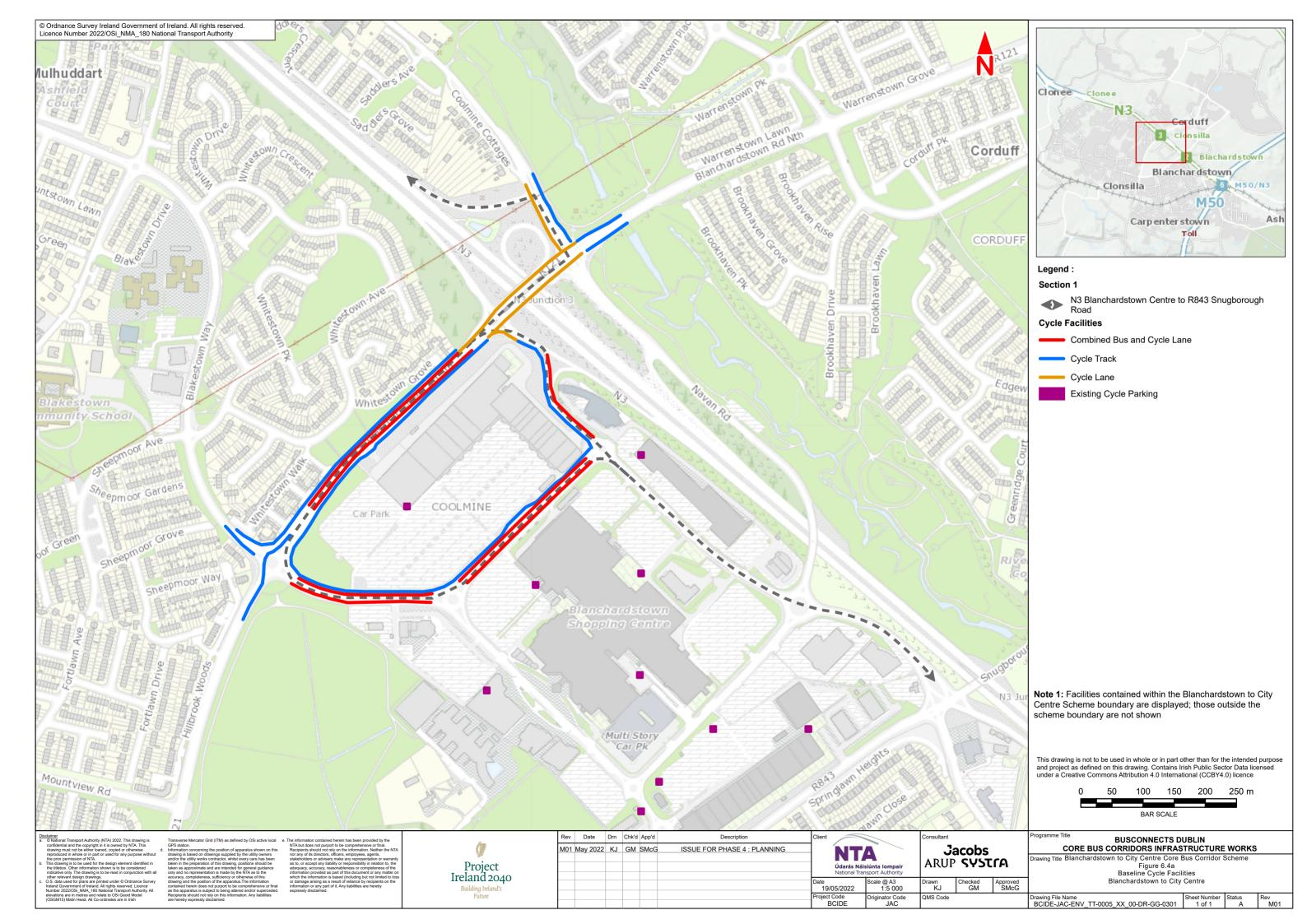




6.4aBaseline Cycle Facilities



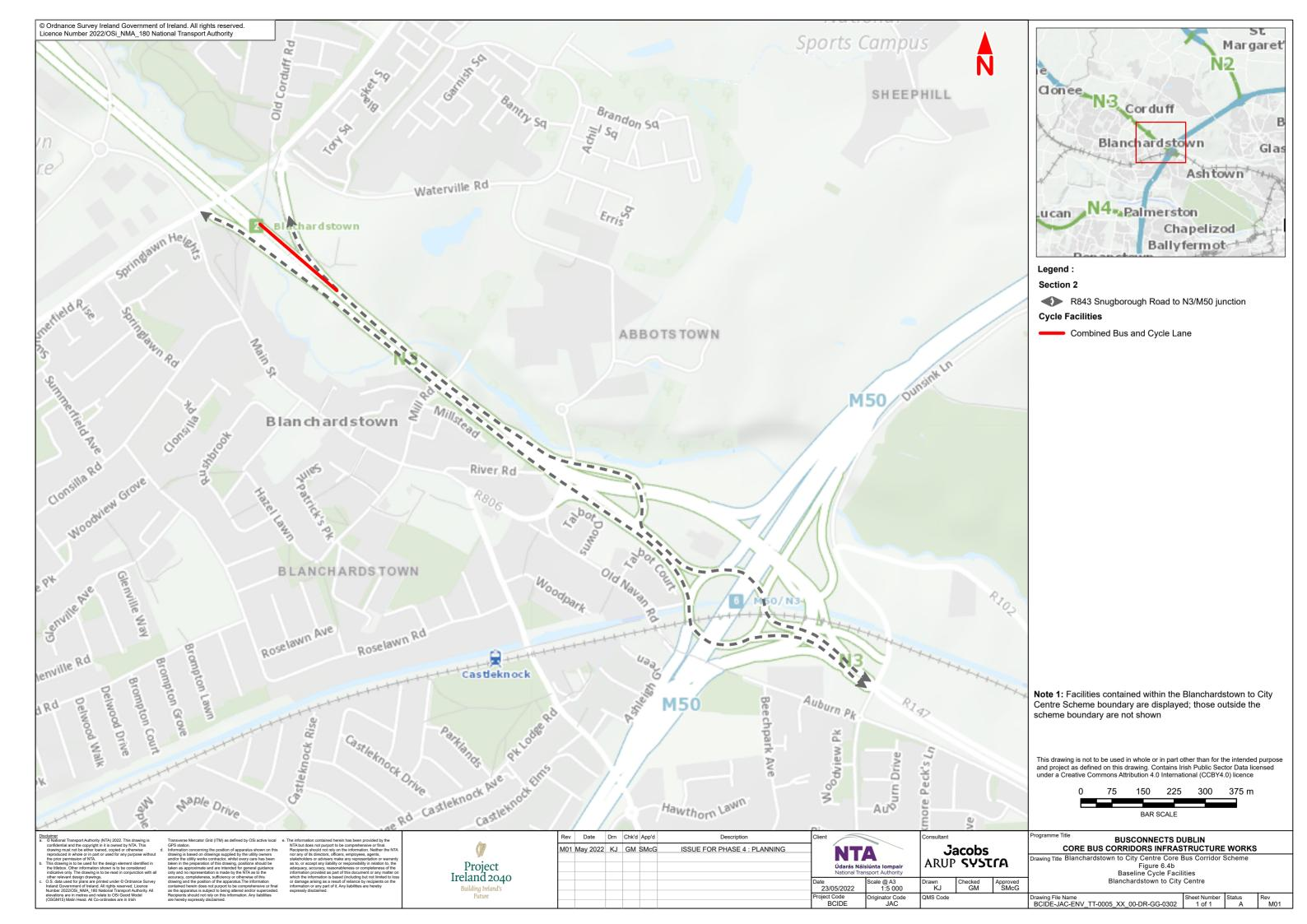




6.4bBaseline Cycle Facilities



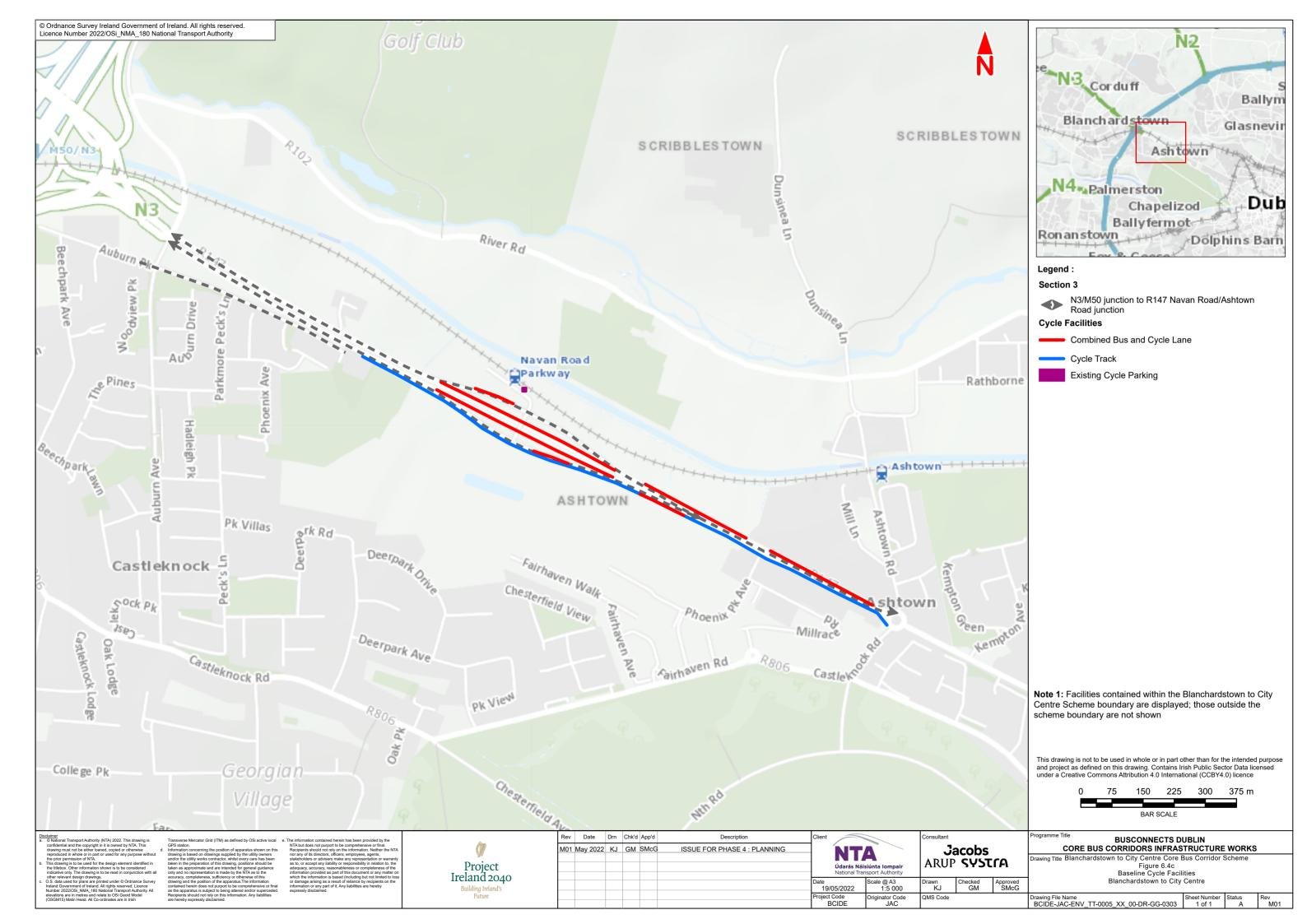





6.4cBaseline Cycle Facilities



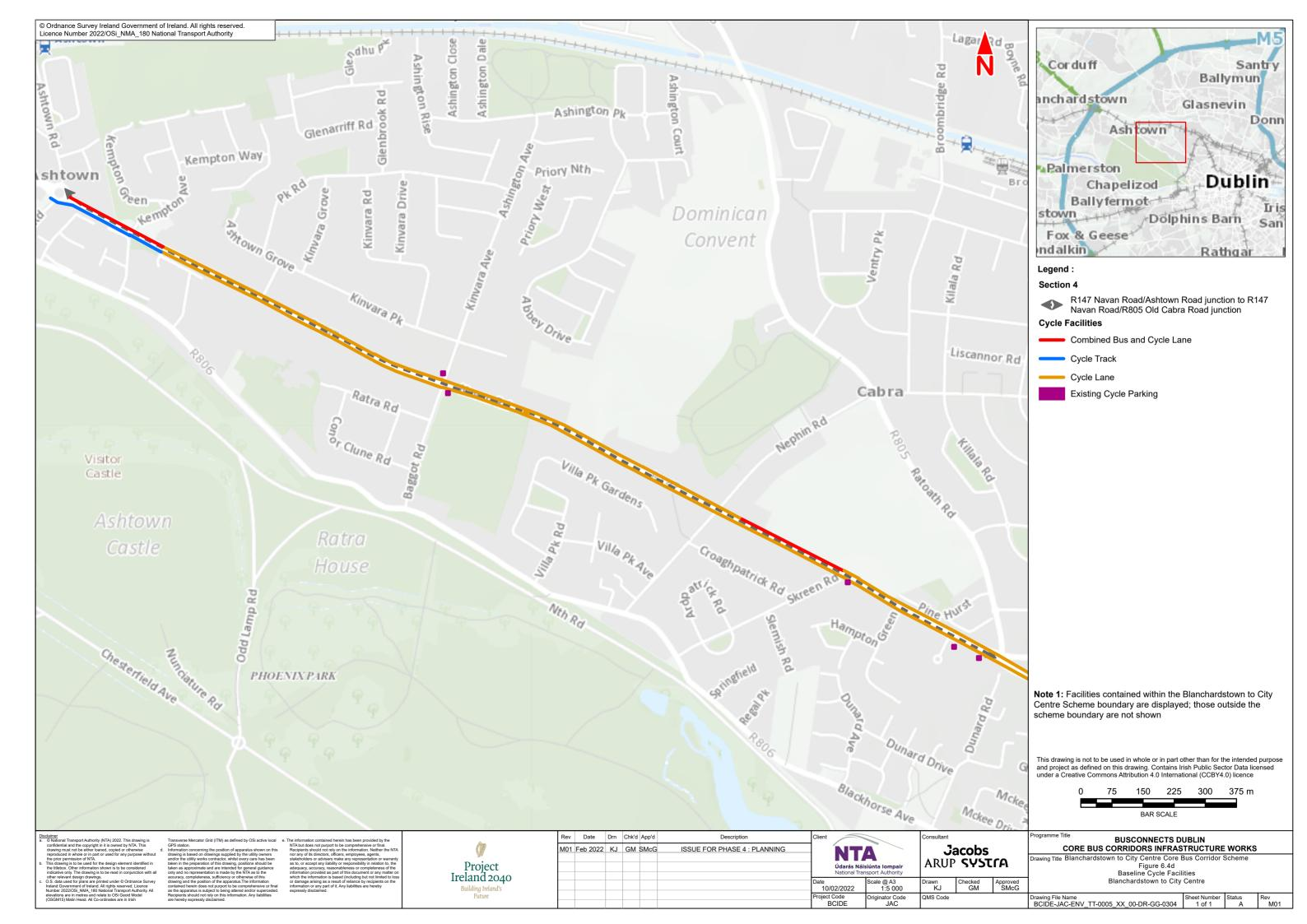




6.4dBaseline Cycle Facilities



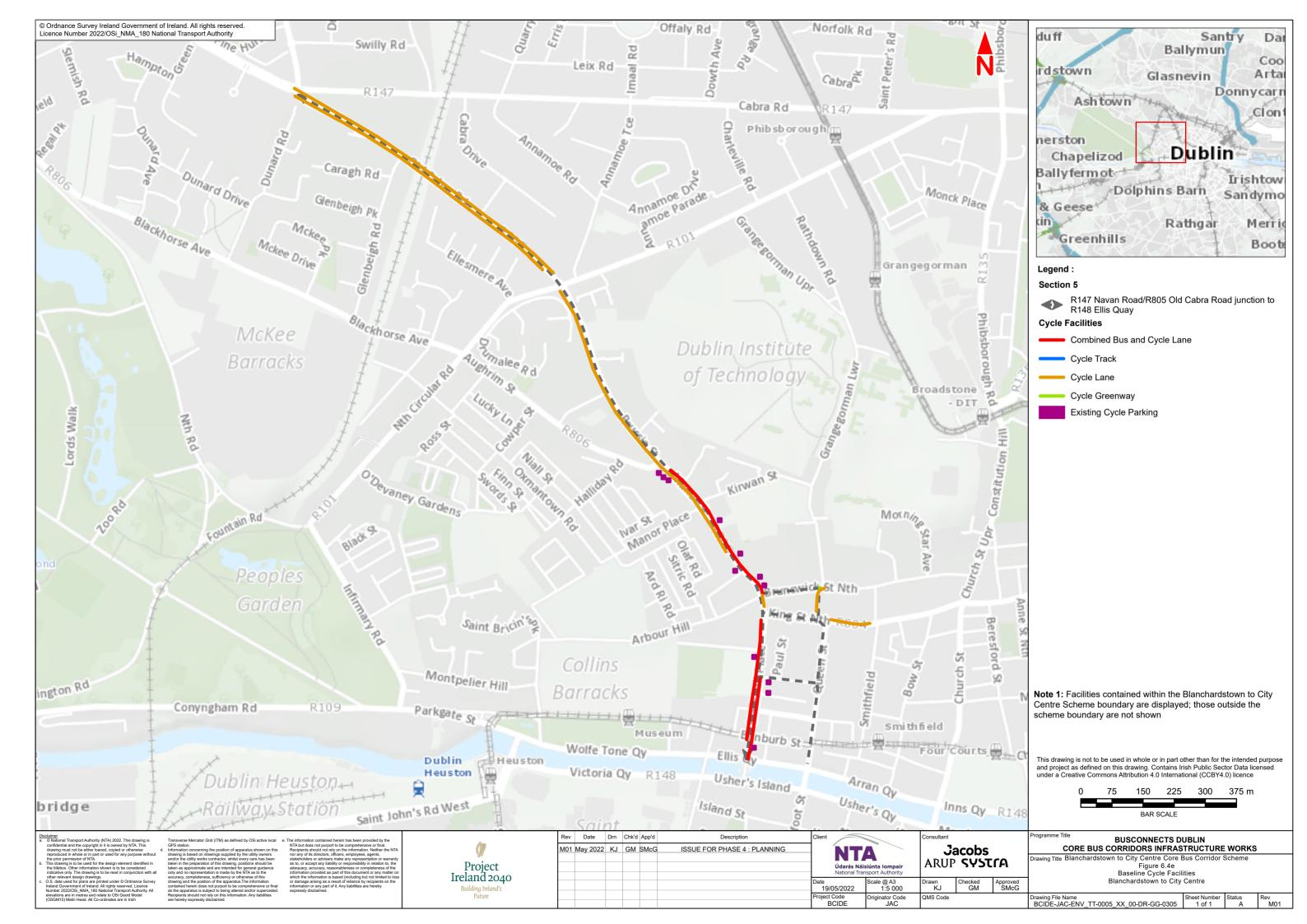





6.4eBaseline Cycle Facilities



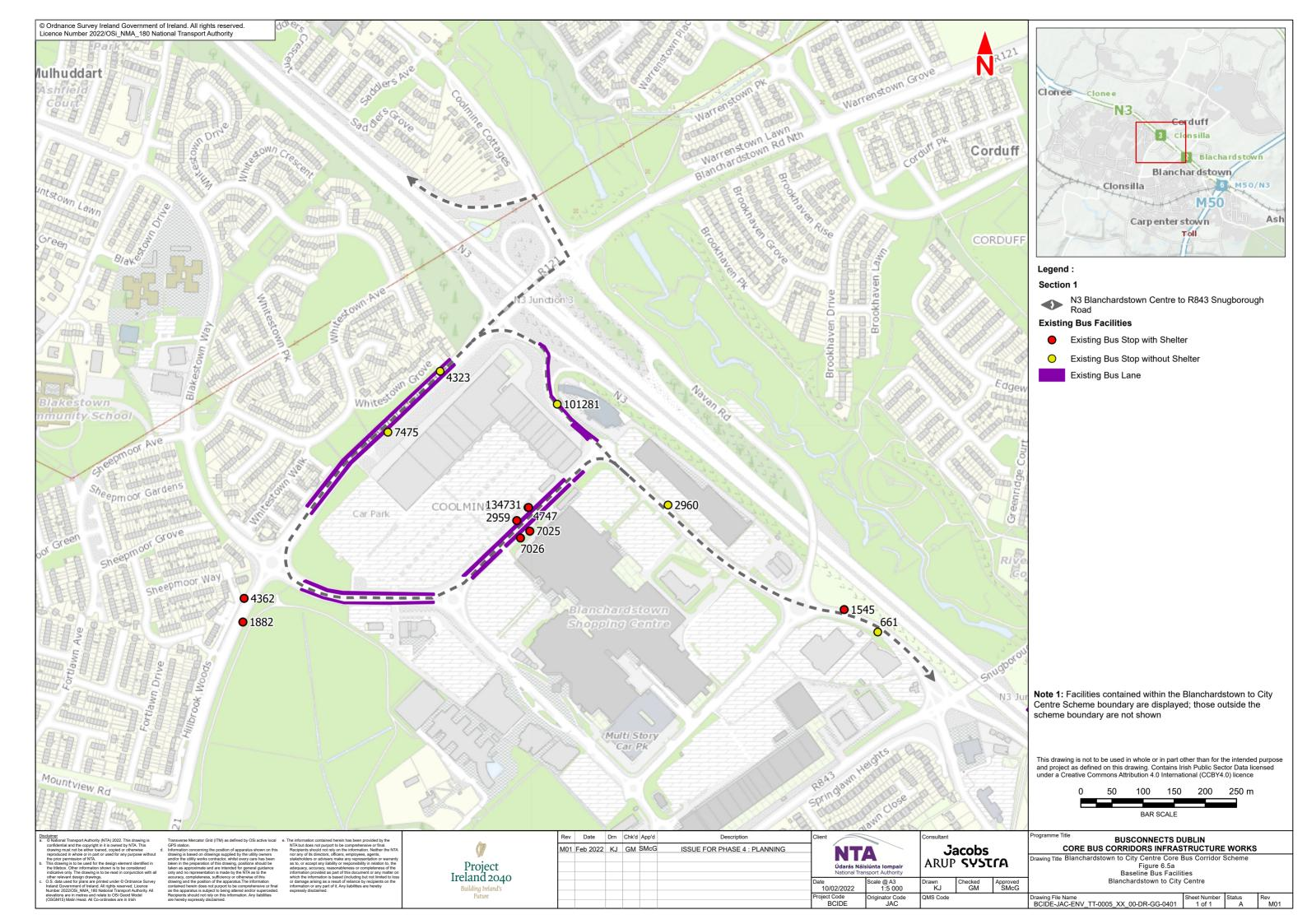





6.5aBaseline Bus Facilities



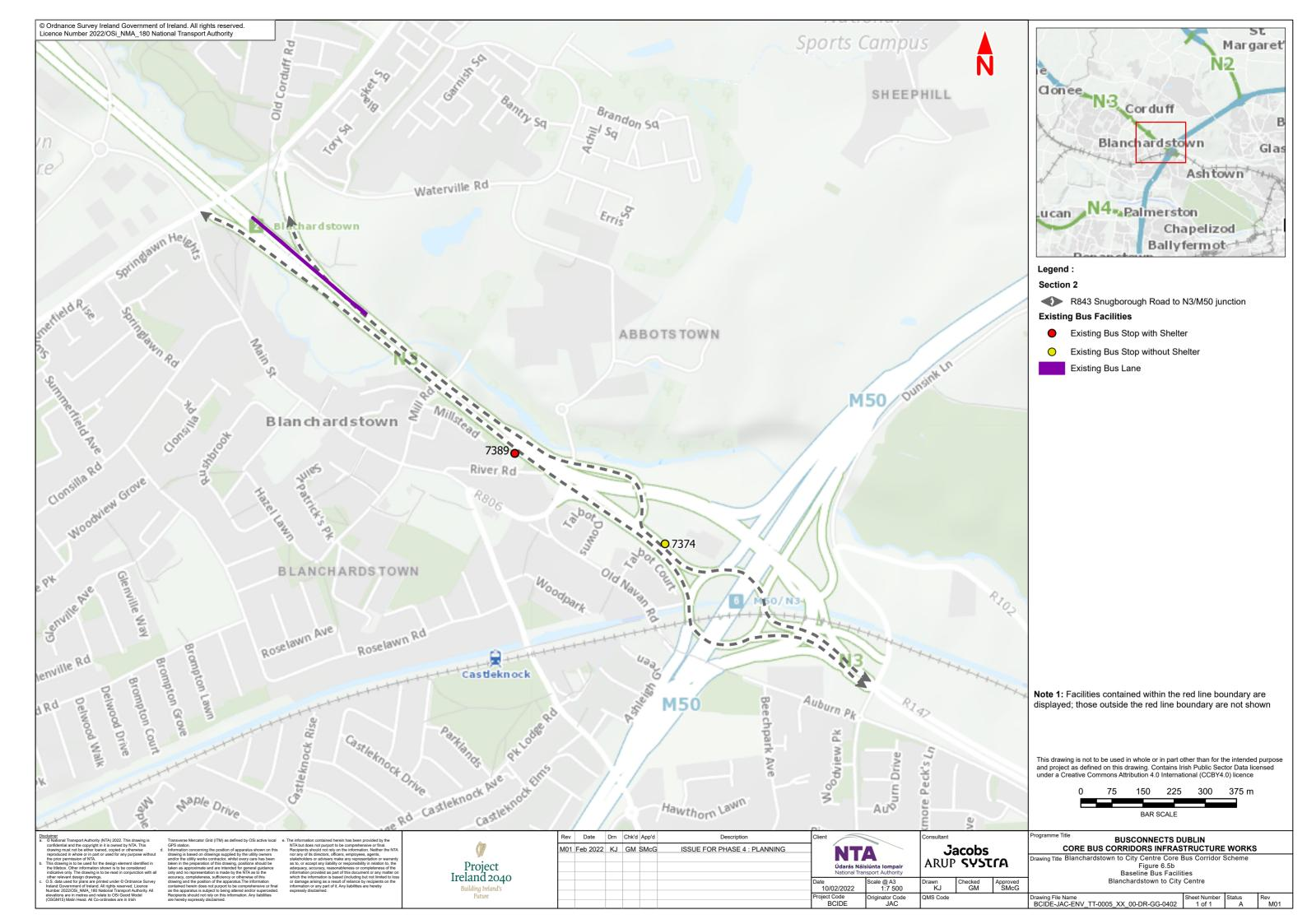




6.5bBaseline Bus Facilities



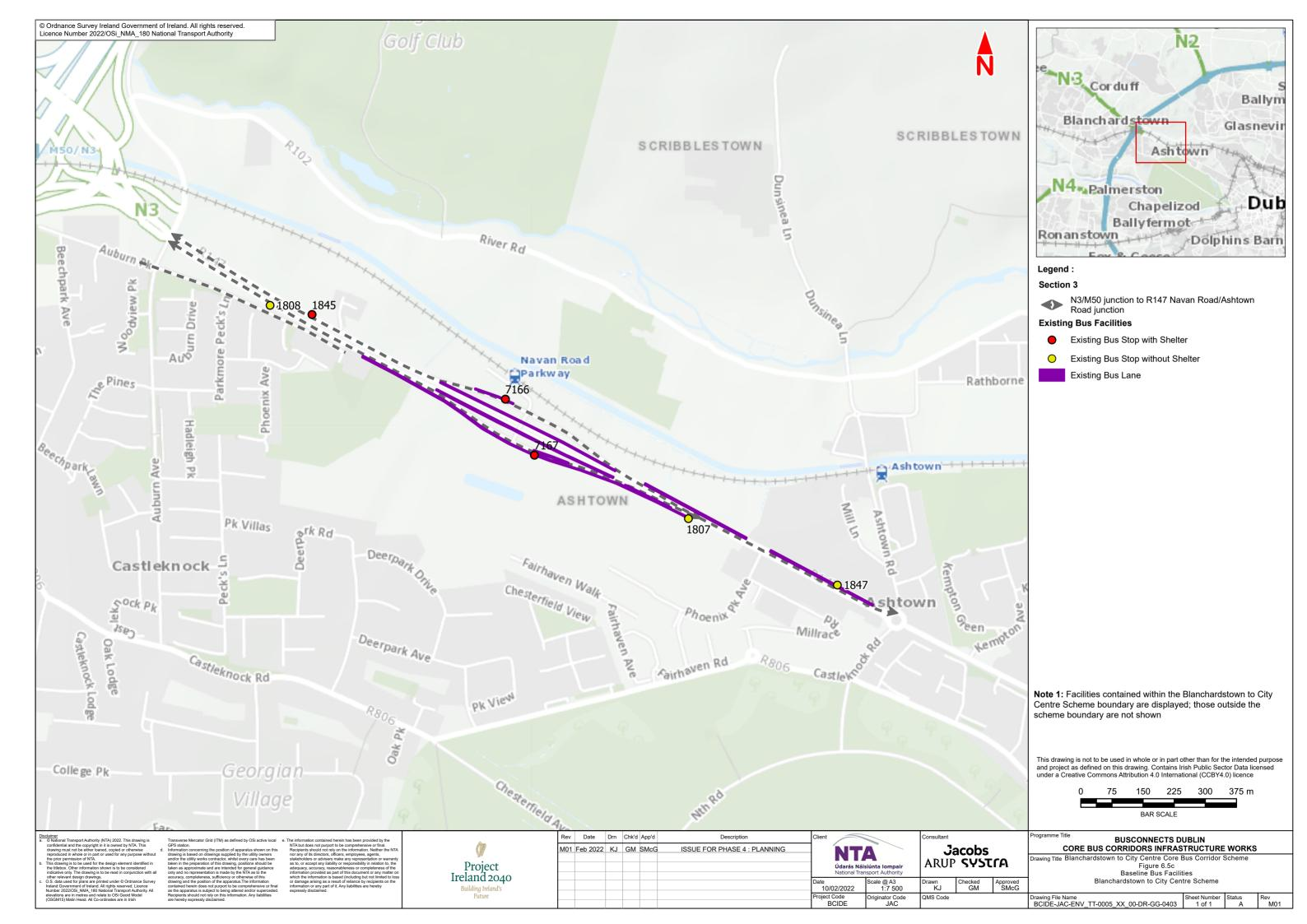





6.5cBaseline Bus Facilities



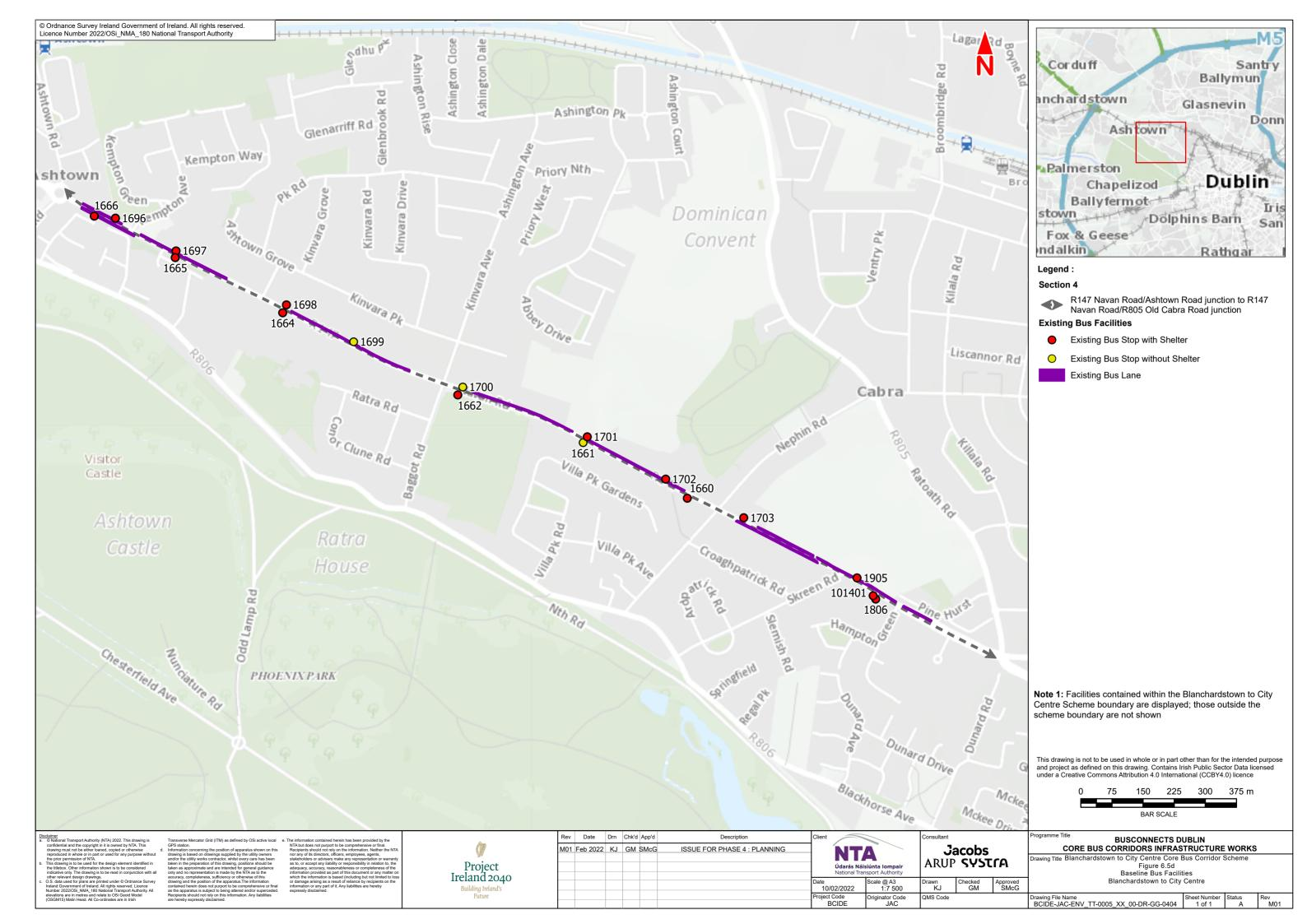





6.5dBaseline Bus Facilities



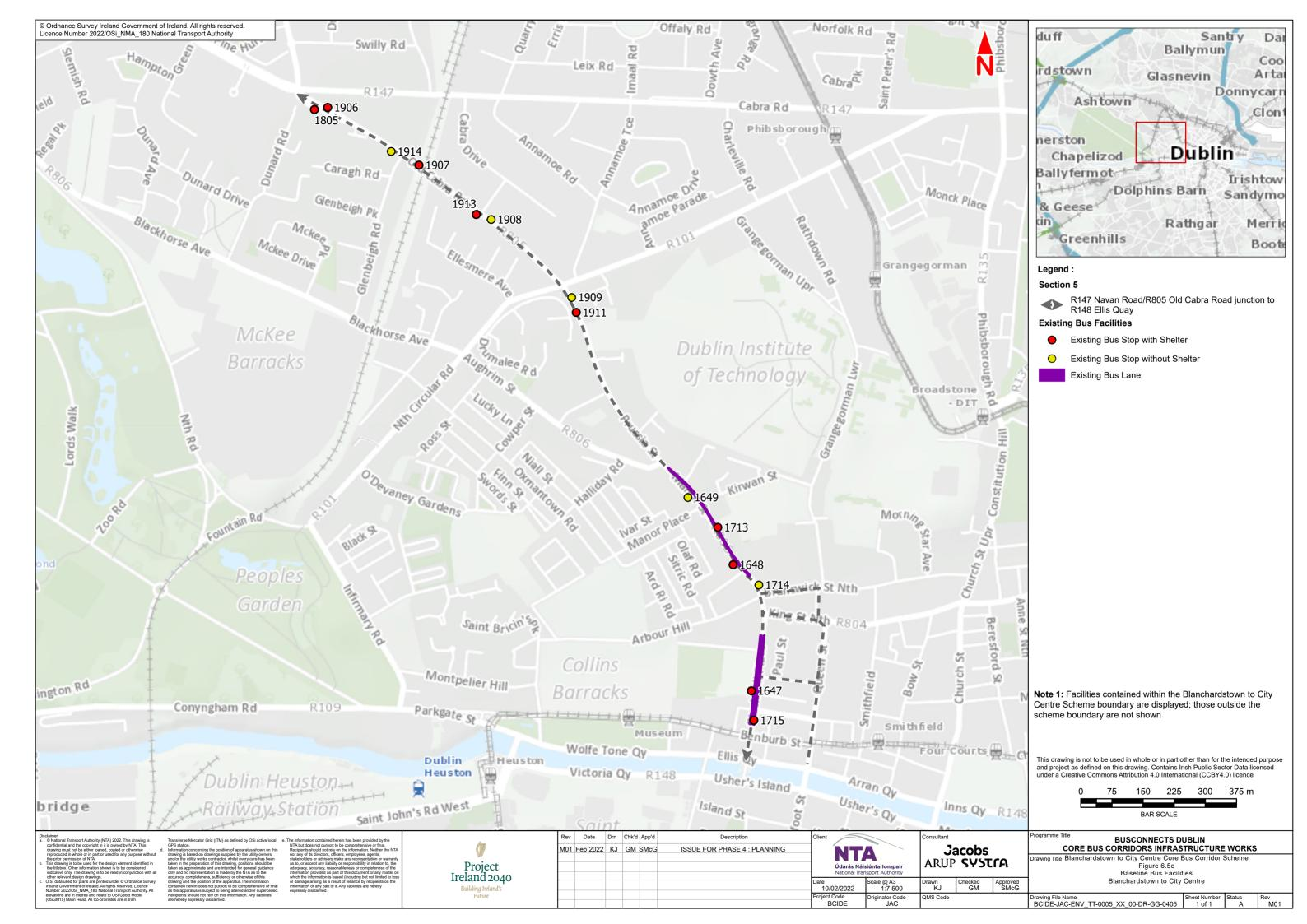




6.5eBaseline Bus Facilities



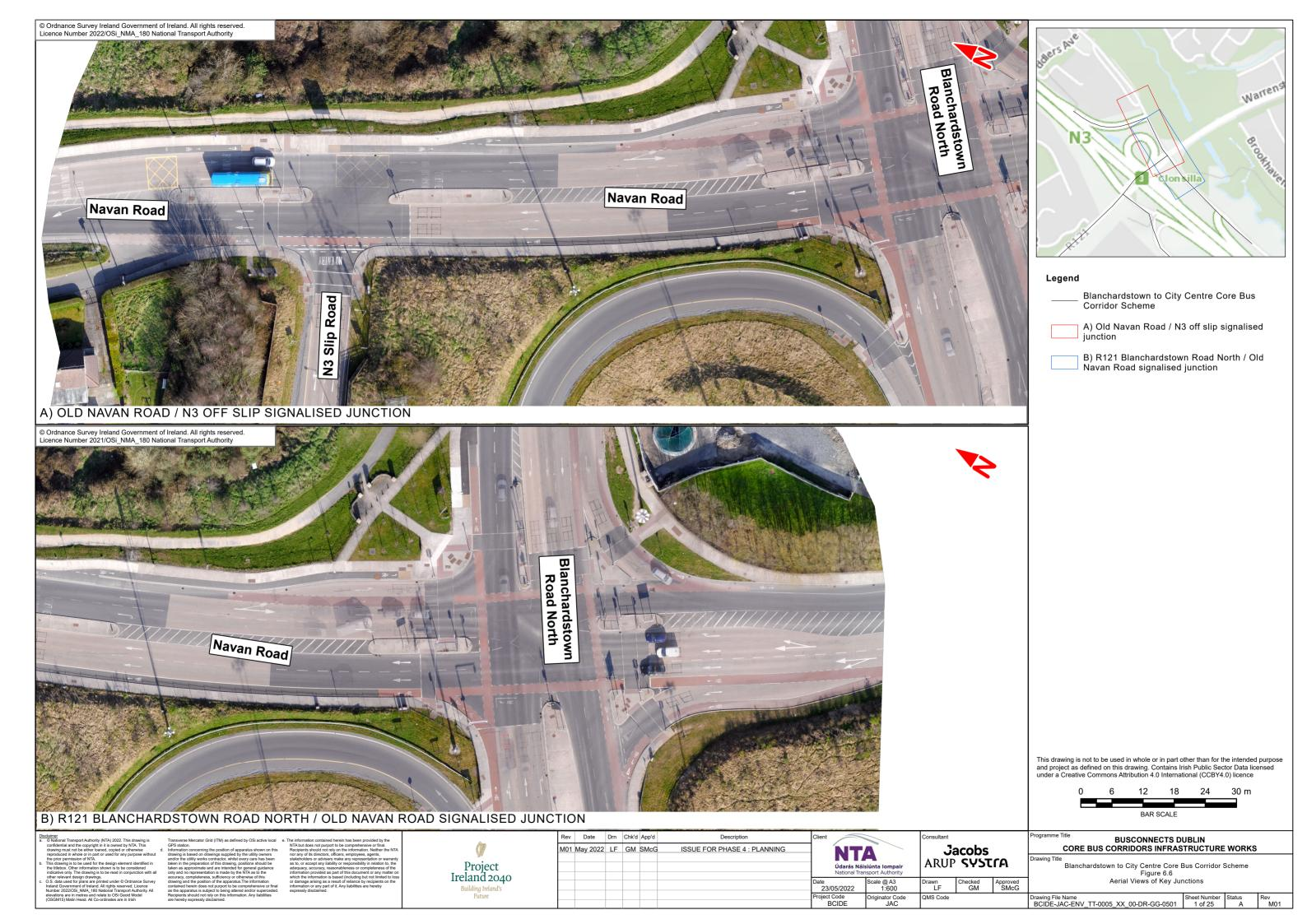


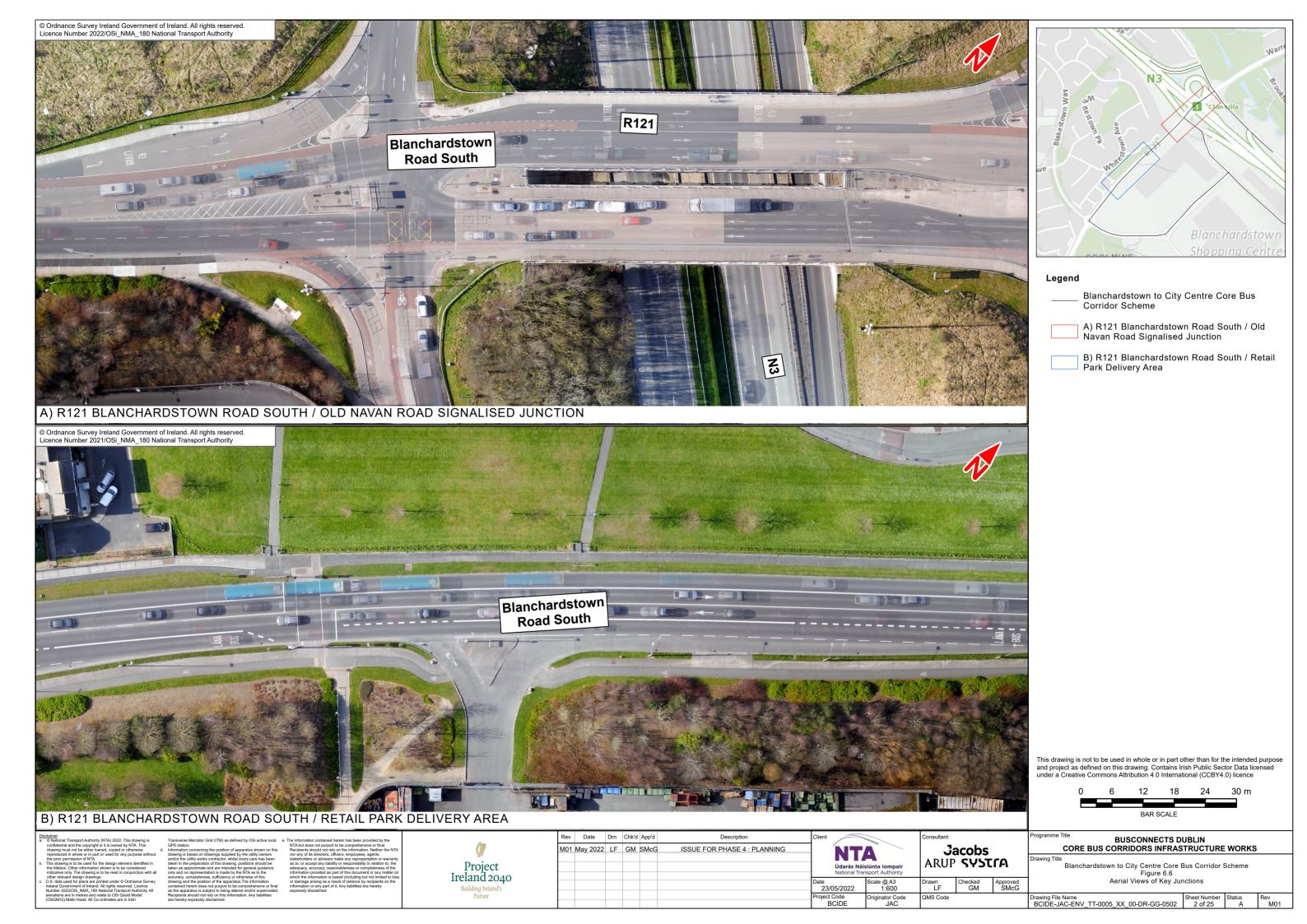



6.6Aerial Views of Key Junctions

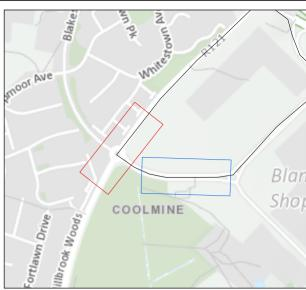












Blanchardstown to City Centre Core Bus Corridor Scheme

A) R121 Blanchardstown Road South / Blakestown Way Priority Roundabout

B) Access Road / West Car Park / Commercial access priority junction



This drawing is not to be used in whole or in part other than for the intended purpose and project as defined on this drawing. Contains Irish Public Sector Data licensed under a Creative Commons Attribution 4.0 International (CCBY4.0) licence

BAR SCALE

Project Ireland 2040

M01	May 2022	LF	GM	SMcG	ISSUE FOR PHASE 4 : PLANNING
	_				

Rev Date Drn Chk'd App'd

NTA

23/05/2022

ect Code BCIDE

Scale @ A3 1:600

Jacobs

ARUP SYSTIA Drawn LF Checked GM

Title BUSCONNECTS DUBLIN CORE BUS CORRIDORS INFRASTRUCTURE WORKS

Blanchardstown to City Centre Core Bus Corridor Scheme Figure 6.6 Aerial Views of Key Junctions

Drawing File Name
BCIDE-JAC-ENV_TT-0005_XX_00-DR-GG-0503
Sheet Number
3 of 25



Blanchardstown Shopping Centre

Blanchardstown to City Centre Core Bus Corridor Scheme

A) Access Road / Access Road South Roundabout

B) Access Road / East Car Park / Goods Access Priority Junction

This drawing is not to be used in whole or in part other than for the intended purpose and project as defined on this drawing. Contains Irish Public Sector Data licensed under a Creative Commons Attribution 4.0 International (CCBY4.0) licence

24 **BAR SCALE**

Project Ireland 2040

M01 May 2022	LF GM	SMcG	ISSUE FOR PHASE 4 : PLANNING


Scale @ A3 1:600 Drawn LF 23/05/2022

Checked Approved SMcG

BUSCONNECTS DUBLIN
CORE BUS CORRIDORS INFRASTRUCTURE WORKS

Blanchardstown to City Centre Core Bus Corridor Scheme Figure 6.6 Aerial Views of Key Junctions

Drawing File Name
BCIDE-JAC-ENV_TT-0005_XX_00-DR-GG-0504
Sheet Number
4 of 25





Blanchardstown to City Centre Core Bus Corridor Scheme

A) R121 Blanchardstown Road South / Blakestown Way Roundabout

B) L3020 / Blanchardstown Centre South Access Priority Roundabout

This drawing is not to be used in whole or in part other than for the intended purpose and project as defined on this drawing. Contains Irish Public Sector Data licensed under a Creative Commons Attribution 4.0 International (CCBY4.0) licence



BUSCONNECTS DUBLIN
CORE BUS CORRIDORS INFRASTRUCTURE WORKS

Blanchardstown to City Centre Core Bus Corridor Scheme Figure 6.6 Aerial Views of Key Junctions

B) L3020 / BLANCHARDSTOWN CENTRE SOUTH ACCESS PRIORITY ROUNDABOUT

- Project Ireland 2040

M01	May 2022	LF	GM	SMcG	ISSUE FOR PHASE 4 : PLANNING
		_	-		

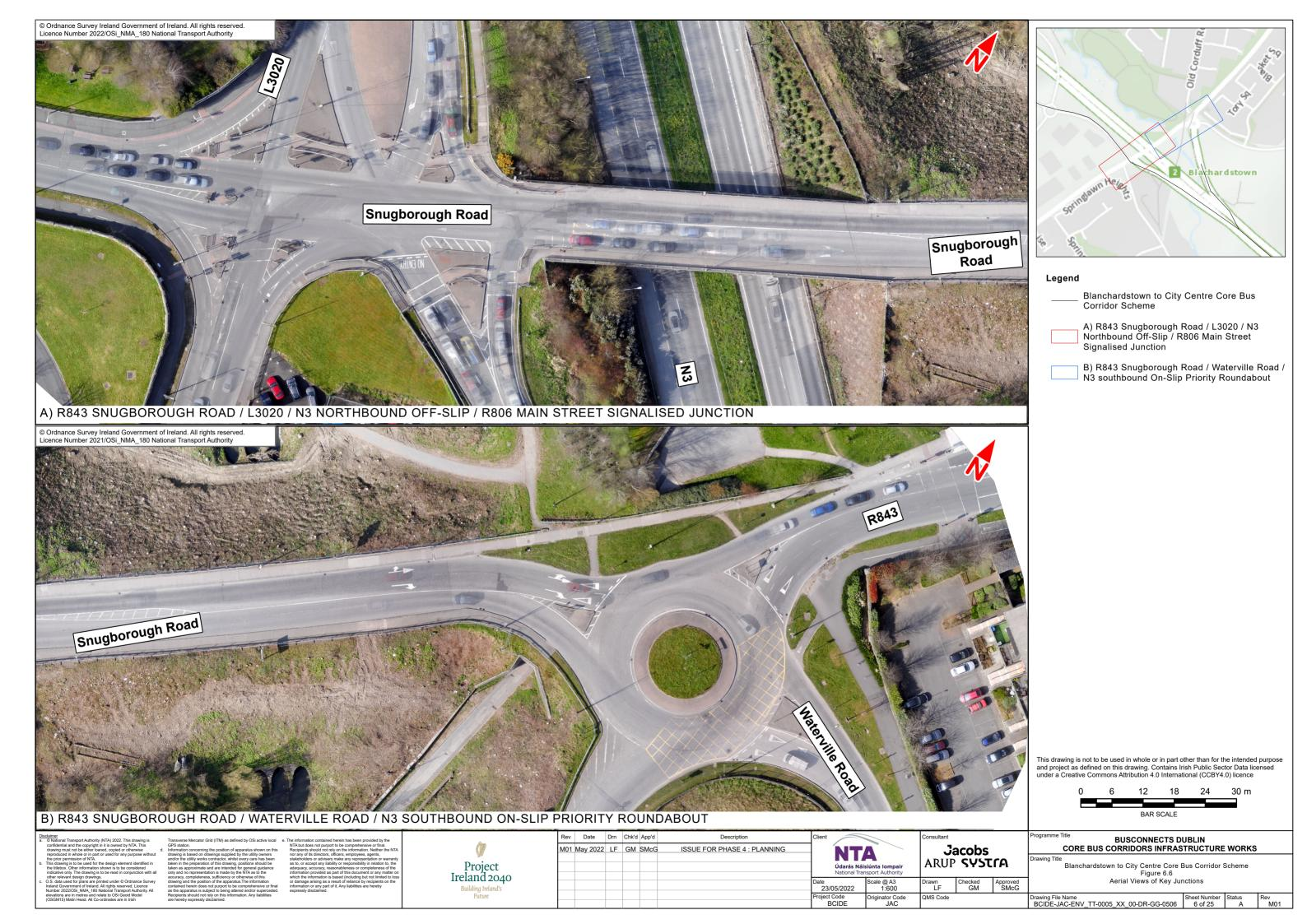
Rev Date Drn Chk'd App'd

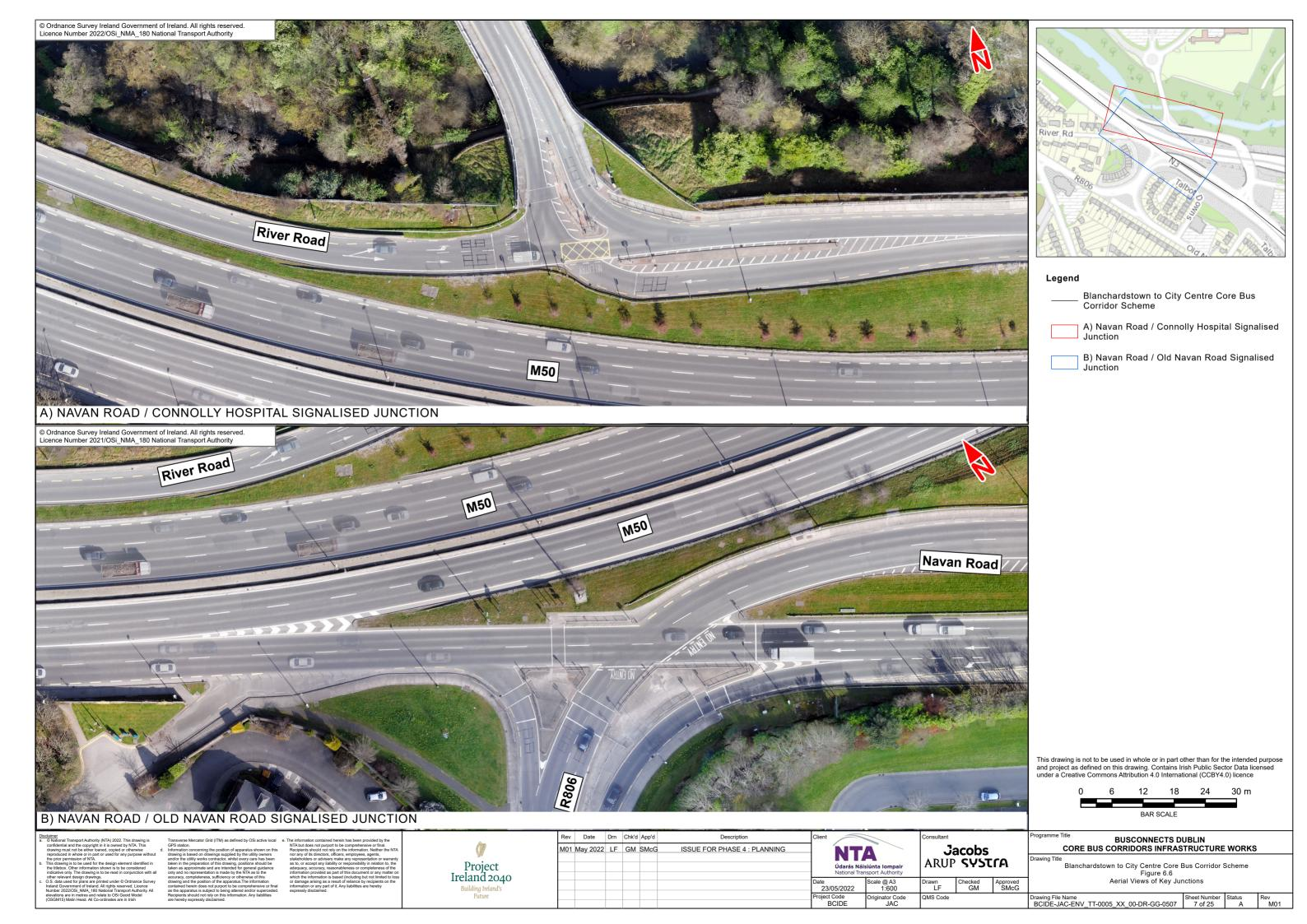
NTA ARUP SYSTIA Scale @ A3 1:600 23/05/2022 ect Code BCIDE


Drawn LF Checked GM


Jacobs

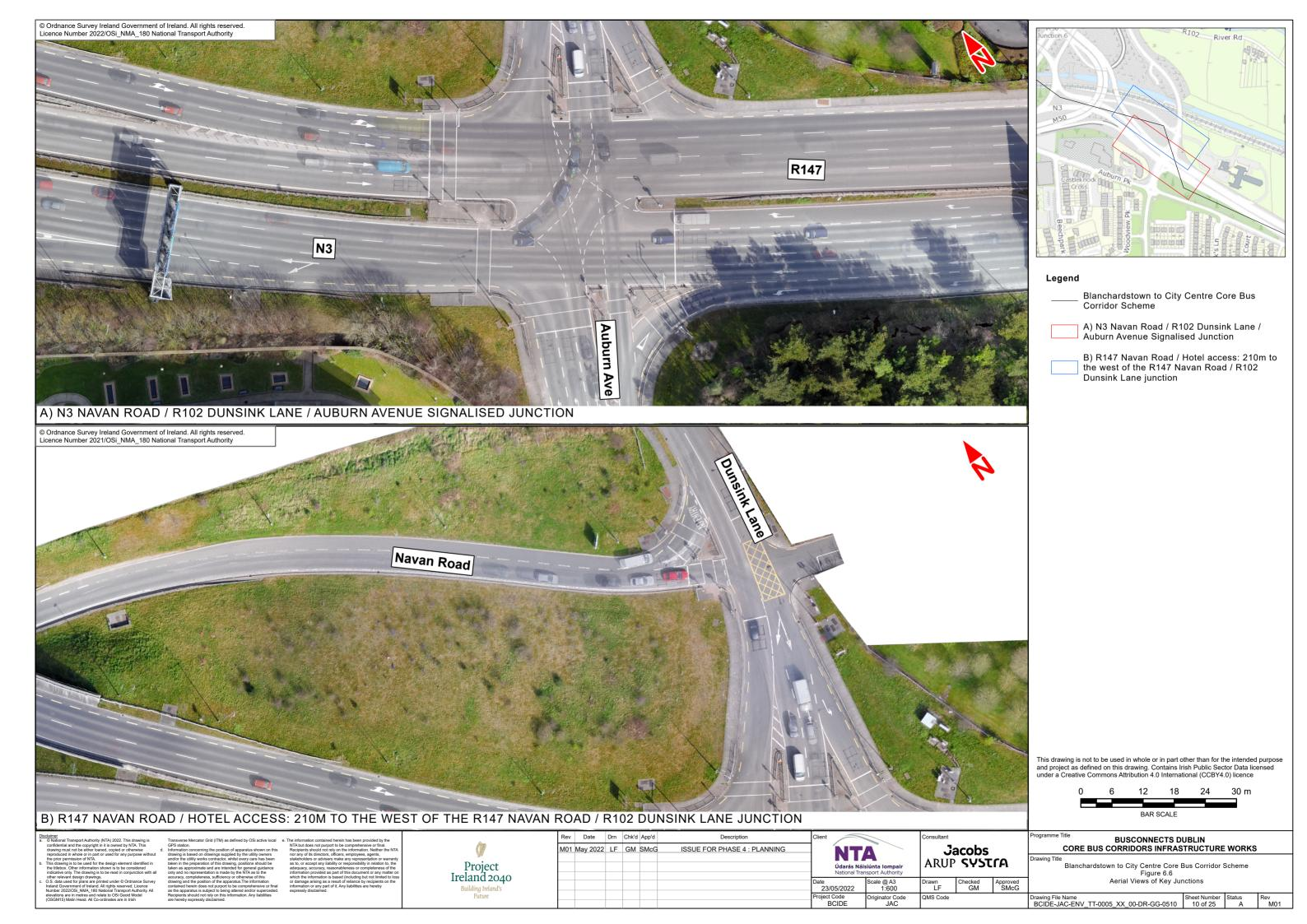
Drawing File Name
BCIDE-JAC-ENV_TT-0005_XX_00-DR-GG-0505
Sheet Number
5 of 25




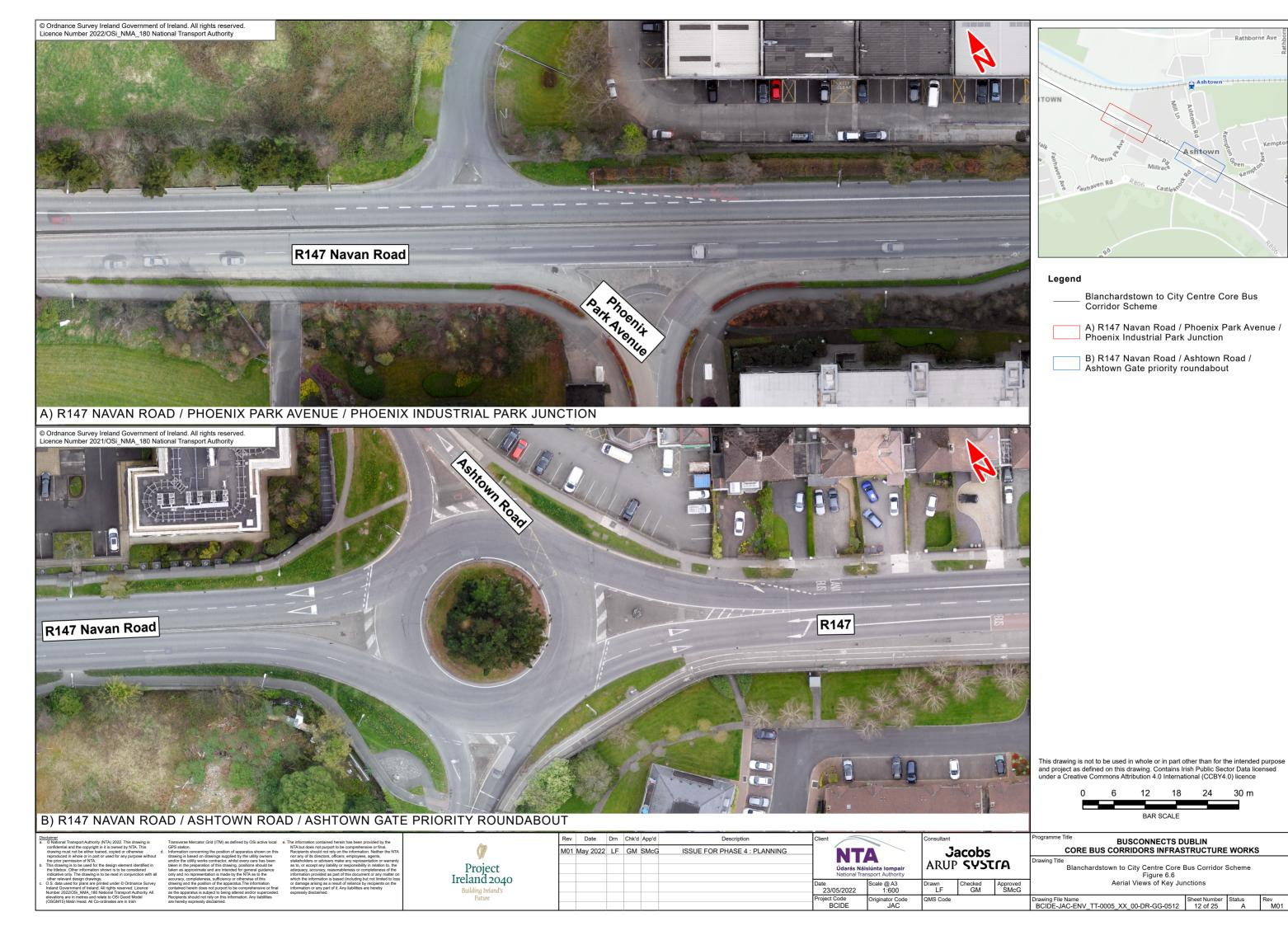




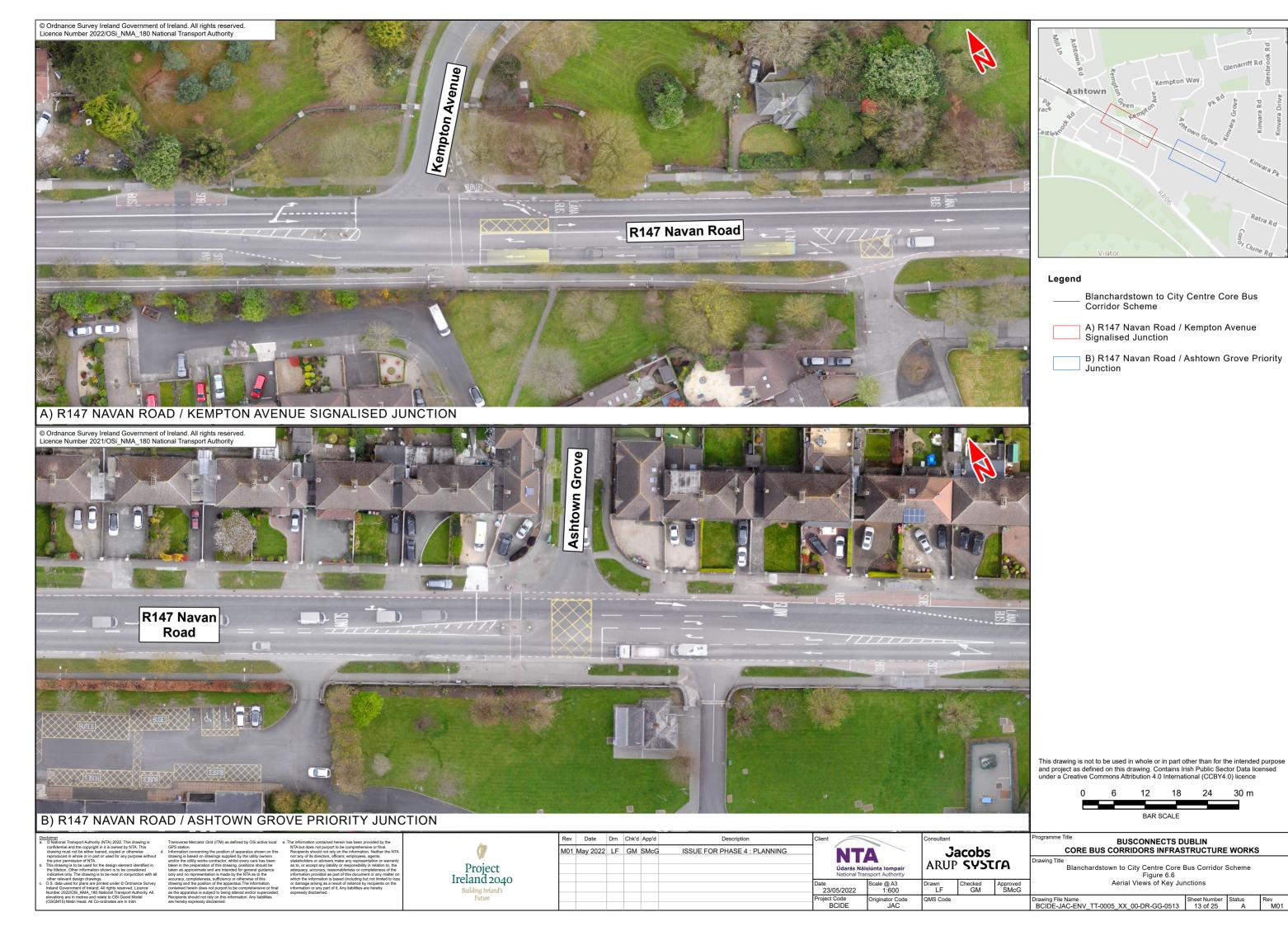


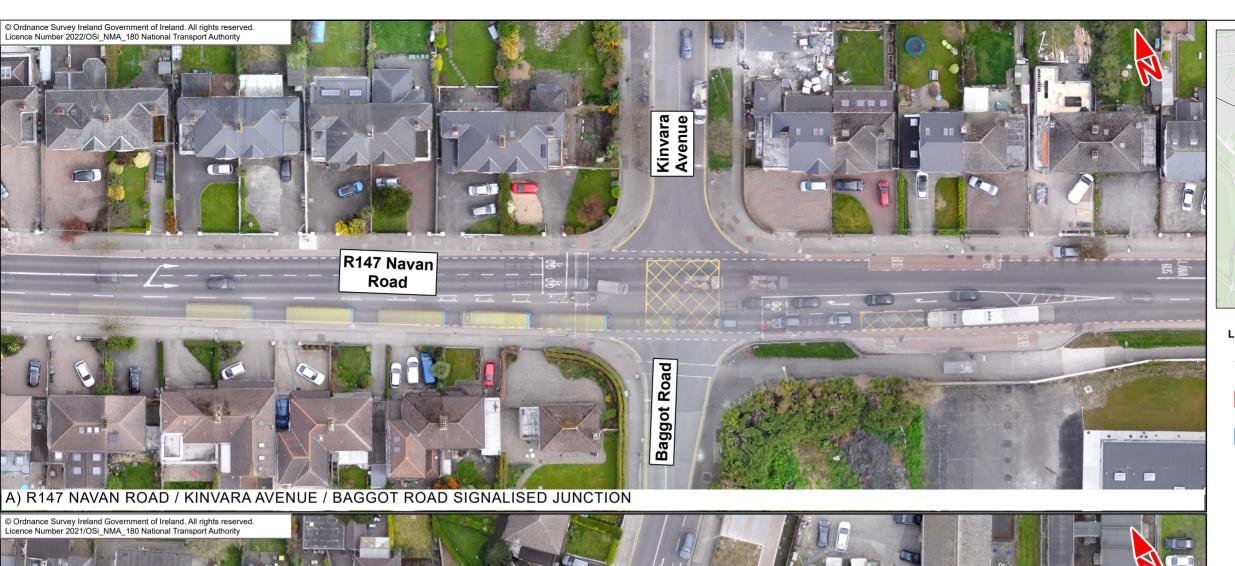







30 m









Blanchardstown to City Centre Core Bus Corridor Scheme

A) R147 Navan Road / Kinvara Avenue / Baggot Road Signalised Junction

B) R147 Navan Road / Nephin Road Signalised Junction

This drawing is not to be used in whole or in part other than for the intended purpose and project as defined on this drawing. Contains Irish Public Sector Data licensed under a Creative Commons Attribution 4.0 International (CCBY4.0) licence



Ø
Project
Ireland 2040
Building Ireland's
Future

M01 May 2022 LF GM SMcG ISSUE FOR PHASE 4 : P	
	ANNING

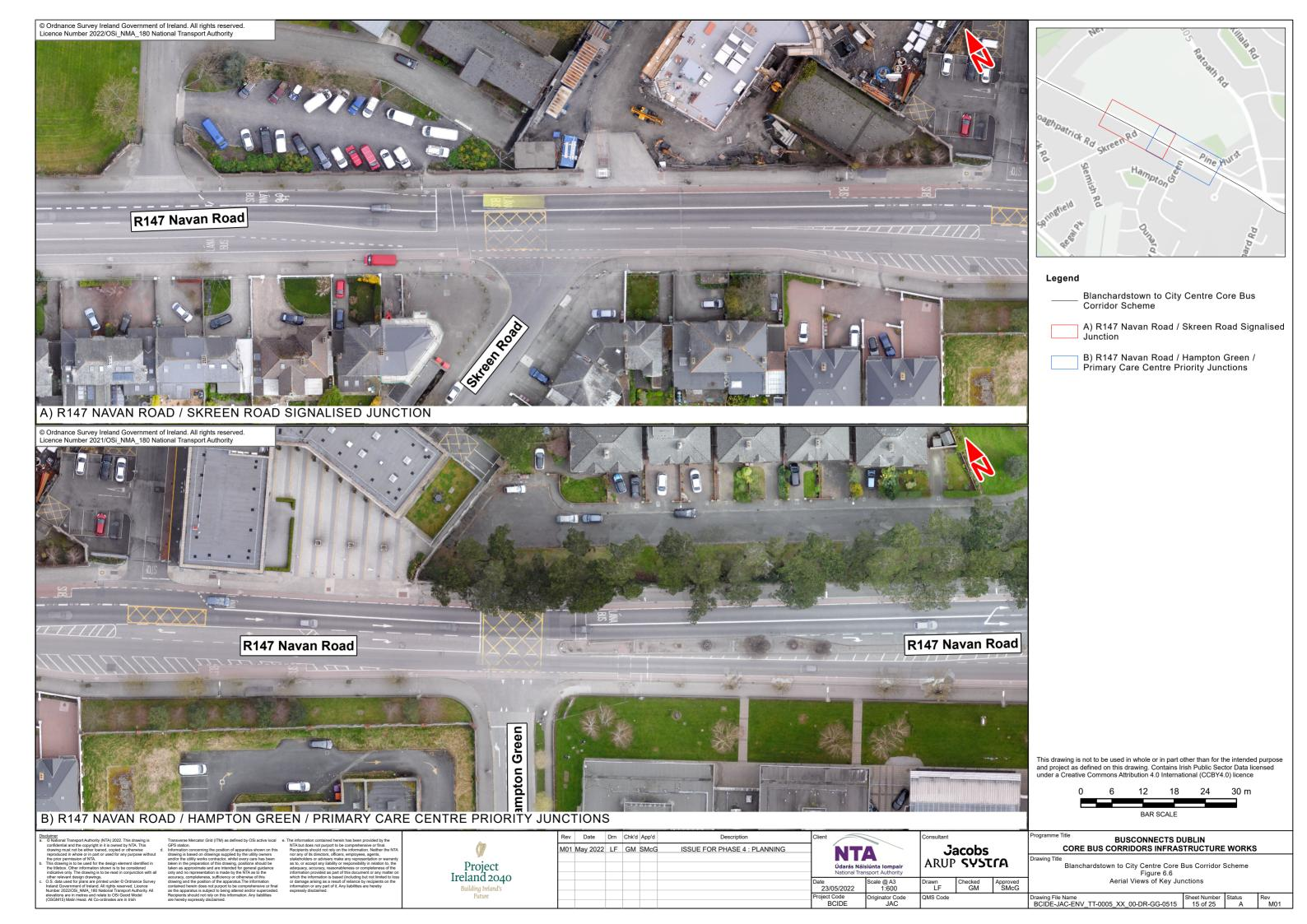
	siúnta lompair ssport Authority	Consultant Ja ARUP	acob: SYS
5/2022	Scale @ A3	Drawn	Checked
	1:600	LF	GM


os STra Checked Approved SMcG

Title BUSCONNECTS DUBLIN CORE BUS CORRIDORS INFRASTRUCTURE WORKS

Blanchardstown to City Centre Core Bus Corridor Scheme Figure 6.6 Aerial Views of Key Junctions

Drawing File Name
BCIDE-JAC-ENV_TT-0005_XX_00-DR-GG-0514
Sheet Number
14 of 25







Swilly Rd Leix Rd Caragh Rd

Legend

Blanchardstown to City Centre Core Bus Corridor Scheme

A) R805 Old Cabra Road / Glenbeigh Road Priority Junction

B) R805 Old Cabra Road / Cabra Drive Priority Junction

This drawing is not to be used in whole or in part other than for the intended purpose and project as defined on this drawing. Contains Irish Public Sector Data licensed under a Creative Commons Attribution 4.0 International (CCBY4.0) licence



B) R805 OLD CABRA ROAD / CABRA DRIVE PRIORITY JUNCTION

R805 Old Cabra Road

Project Ireland 2040

Rev	Date	Drn	Chk'd	App'd	Description
M01	May 2022	LF	GM	SMcG	ISSUE FOR PHASE 4 : PLANNING
			_		

Scale @ A3 1:600

ate 23/05/2022

Jacobs

ARUP SYSTIA Drawn LF Checked GM

Title BUSCONNECTS DUBLIN CORE BUS CORRIDORS INFRASTRUCTURE WORKS

Blanchardstown to City Centre Core Bus Corridor Scheme Figure 6.6 Aerial Views of Key Junctions

Drawing File Name
BCIDE-JAC-ENV_TT-0005_XX_00-DR-GG-0517
Sheet Number
17 of 25




Annan e Ave

Legend

Blanchardstown to City Centre Core Bus Corridor Scheme

A) R805 Old Cabra Road / Supermarket Access Priority Junction

B) R805 Old Cabra Road / R101 North Circular Road Signalised Junction



This drawing is not to be used in whole or in part other than for the intended purpose and project as defined on this drawing. Contains Irish Public Sector Data licensed under a Creative Commons Attribution 4.0 International (CCBY4.0) licence



B) R805 OLD CABRA ROAD / R101 NORTH CIRCULAR ROAD SIGNALISED JUNCTION

Project
Ireland 2040
Building Ireland's
Enture

Rev	Date	Drn	Chk'd	App'd	Description	C
M01	May 2022	LF	GM	SMcG	ISSUE FOR PHASE 4 : PLANNING	
						l
						l
						[
						L

	Consultant
is Náisiúnta Iompair	Jacobs
nal Transport Authority	ARUP SYSTIA

1:600

Drawn LF Checked GM BUSCONNECTS DUBLIN
CORE BUS CORRIDORS INFRASTRUCTURE WORKS

Blanchardstown to City Centre Core Bus Corridor Scheme Figure 6.6 Aerial Views of Key Junctions

Drawing File Name
BCIDE-JAC-ENV_TT-0005_XX_00-DR-GG-0518
Sheet Number
18 of 25





Blanchardstown to City Centre Core Bus Corridor Scheme

A) R805 Prussia Street / Park Shopping Centre Signalised Junction

B) R805 Prussia Street / St Joseph's Road Priority Junction



This drawing is not to be used in whole or in part other than for the intended purpose and project as defined on this drawing. Contains Irish Public Sector Data licensed under a Creative Commons Attribution 4.0 International (CCBY4.0) licence



Q
Project
Ireland 2040
Building Ireland's

	Rev	Date	Drn	Cnka	App.a	Description
	M01	May 2022	LF	GM	SMcG	ISSUE FOR PHASE 4 : PLANNING
)						

NTA

ate 23/05/2022

ect Code BCIDE

Scale @ A3 1:600 Drawn LF Checked Approved SMcG

Jacobs ARUP SYSTIA

BUSCONNECTS DUBLIN
CORE BUS CORRIDORS INFRASTRUCTURE WORKS

Blanchardstown to City Centre Core Bus Corridor Scheme Figure 6.6 Aerial Views of Key Junctions

Drawing File Name
BCIDE-JAC-ENV_TT-0005_XX_00-DR-GG-0519
Sheet Number
19 of 25



of Technology

A Brunswick

King Co. Vin

Blanchardstown to City Centre Core Bus Corridor Scheme

A) R805 Manor Street / R806 Aughrim Street Priority Junction

B) R805 Manor Street / Kirwan Street / Manor Place Priority Junctions

This drawing is not to be used in whole or in part other than for the intended purpose and project as defined on this drawing. Contains Irish Public Sector Data licensed under a Creative Commons Attribution 4.0 International (CCBY4.0) licence



B) R805 MANOR STREET / KIRWAN STREET / MANOR PLACE PRIORITY JUNCTIONS

R805 Manor Street

- reproduced in whole or in part or used for any purpose without the prior permission of NTA.

 This drawing is to be used for the design element identified in the titlebox. Other information shown is to be considered indicative only. The drawing is to be read in conjunction with all other relevant design drawing.
- other relevant design drawings.

 C. O.S. data used for plans are printed under © Ordnance Sur Ireland Government of Ireland. All rights reserved. Licence Number 2022/OSI, NMA, 180 National Transport Authority. elevations are in metres and relate to OSI Geoid Model (OSIGM15) Malin Head. All Co-ordinates are in Irish.
- 1895 station.

 On the station of the state o
- e. The information contained herein has been provided by the NTA but does not purport to be comprehensive or final. Recipients should not rely on the information. Neither the NTA nor any of its directors, officers, employees, agents, warran, as to, or accept any sileating or responsibility in relation to. The adequacy, accuracy, reasonableness or completeness of the information provided as part of this document or any matter or which the information is based (including but not limited to los information are any extra off. Any in the limited and the contraction of the complete on the information are any extra off. Any in but less than the contraction of the information are award off. Any failables are previous on the information or any extra off. Any failables are previous on the
- Project
 Ireland 2040
 Building Ireland's
 Future

R805 Manor Street

Manor PI

Rev	Date	Drn	Chk'd	App'd	Description	С
M01	May 2022	LF	GM	SMcG	ISSUE FOR PHASE 4 : PLANNING	
						l
						Di
						ľ
	⊢				1 1 1 1 1 1 1 1 1 1 1 1 1 1 1 1 1 1 1 1	

nt		ľ
	NTA	
	Údarás Náisiúnta Iompair National Transport Authority	

is Náisiúnta Iompair
hal Transport Authority
Scale @ A3
1:600

Drawn
LF

Che

Jacobs ARUP SYSTIA

Drawn Checked Approved SMcG

Drawing Ti

Programme Title

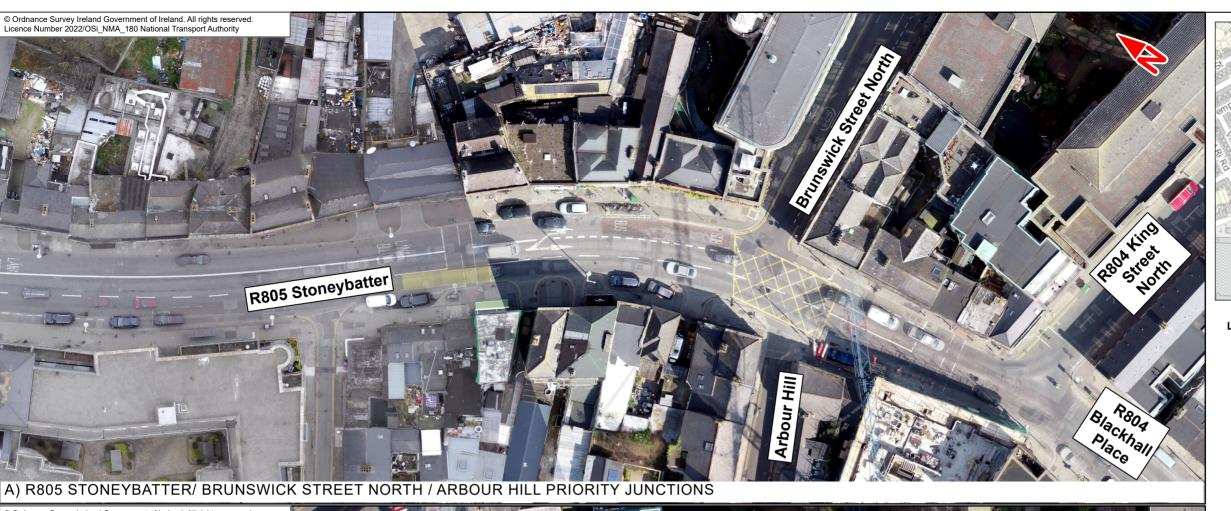
BUSCONNECTS DUBLIN

CORE BUS CORRIDORS INFRASTRUCTURE WORKS

Drawing Title

Rlanchardstown to City Centre Core Bus Corridor Scheme

g Title Blanchardstown to City Centre Core Bus Corridor Scheme Figure 6.6 Aerial Views of Key Junctions



Blanchardstown to City Centre Core Bus Corridor Scheme

A) R805 Stoneybatter/ Brunswick Street North / Arbour Hill Priority Junctions

B) R804 Blackhall Place / R804 King Street North Signalised Junction

© Ordnance Survey Ireland Government of Ireland. All rights reserved. Licence Number 2021/OSi_NMA_180 National Transport Authority R804 King Street North Blackhall Place B) R804 BLACKHALL PLACE / R804 KING STREET NORTH SIGNALISED JUNCTION

This drawing is not to be used in whole or in part other than for the intended purpose and project as defined on this drawing. Contains Irish Public Sector Data licensed under a Creative Commons Attribution 4.0 International (CCBY4.0) licence



Project
Ireland 2040
Building Ireland's
Future

Rev	Date	Drn	Chk'd	App'd	Description	ı
M01	May 2022	LF	GM	SMcG	ISSUE FOR PHASE 4 : PLANNING]
						4
						_
						-
						_

Jacobs

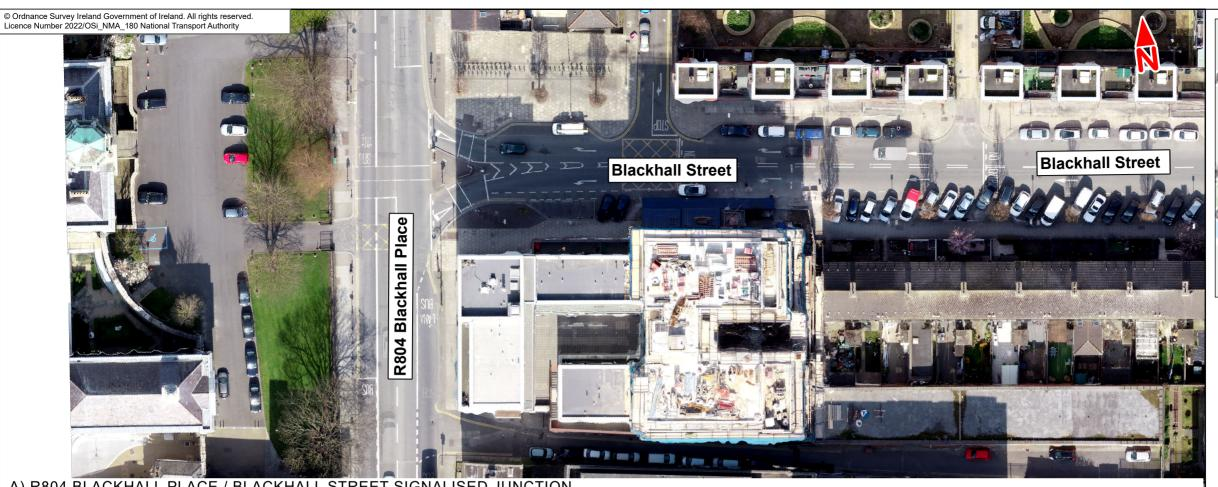
Scale @ A3 1:600

ARUP SYSTIA Drawn LF Checked GM

BUSCONNECTS DUBLIN
CORE BUS CORRIDORS INFRASTRUCTURE WORKS

Blanchardstown to City Centre Core Bus Corridor Scheme Figure 6.6 Aerial Views of Key Junctions

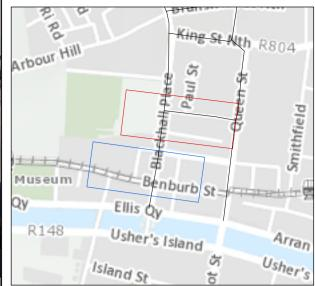
Drawing File Name
BCIDE-JAC-ENV_TT-0005_XX_00-DR-GG-0521
Sheet Number
21 of 25



A) R804 BLACKHALL PLACE / BLACKHALL STREET SIGNALISED JUNCTION

© Ordnance Survey Ireland Government of Ireland. All rights reserved. Licence Number 2021/OSi_NMA_180 National Transport Authority





Legend

Blanchardstown to City Centre Core Bus Corridor Scheme

A) R804 Blackhall Place / Blackhall Street Signalised Junction

B) Blackhall Place / Benburb Street Signalised Junction

This drawing is not to be used in whole or in part other than for the intended purpose and project as defined on this drawing. Contains Irish Public Sector Data licensed under a Creative Commons Attribution 4.0 International (CCBY4.0) licence



B) BLACKHALL PLACE / BENBURB STREET SIGNALISED JUNCTION

Project
Ireland 2040
Building Ireland's
Enture

Rev	Date	Drn	Chk'd	App'd	Description
M01	May 2022	LF	GM	SMcG	ISSUE FOR PHASE 4 : PLANNING

	siúnta lompair	C
te 23/05/2022	Scale @ A3 1:600	Dı

23/05/2022

Jacobs


ARUP SYSTIA Drawn LF Checked GM

Title BUSCONNECTS DUBLIN CORE BUS CORRIDORS INFRASTRUCTURE WORKS

Blanchardstown to City Centre Core Bus Corridor Scheme Figure 6.6 Aerial Views of Key Junctions

Drawing File Name
BCIDE-JAC-ENV_TT-0005_XX_00-DR-GG-0522
Sheet Number
22 of 25

© Ordnance Survey Ireland Government of Ireland. All rights reserved. Licence Number 2022/OSi_NMA_180 National Transport Authority





Legend

Blanchardstown to City Centre Core Bus Corridor Scheme

A) R804 Blackhall Place / R148 Ellis Quay / James Joyce Bridge Signalised Junction

B) R804 Brunswick Street North / Grangegorman Lower / George's Lane





This drawing is not to be used in whole or in part other than for the intended purpose and project as defined on this drawing. Contains Irish Public Sector Data licensed under a Creative Commons Attribution 4.0 International (CCBY4.0) licence

0	6	12	18	24	30 m
	•	BAR S	SCALE		

B) R804 BRUNSWICK STREET NORTH / GRANGEGORMAN LOWER / GEORGE'S LANE

Ø
Project
Ireland 2040
Building Ireland's
Future

Rev	Date	Drn	Chk'd	App'd	Description	С
M01	May 2022	LF	GM	SMcG	ISSUE FOR PHASE 4 : PLANNING	
						D
						Pr
						J۲ſ

	Consultant
Údarás Náisiúnta Iompair	Jacobs
National Transport Authority	ARUP SYST

1:600

CCA Drawn LF Checked GM


Title BUSCONNECTS DUBLIN CORE BUS CORRIDORS INFRASTRUCTURE WORKS

Blanchardstown to City Centre Core Bus Corridor Scheme Figure 6.6 Aerial Views of Key Junctions

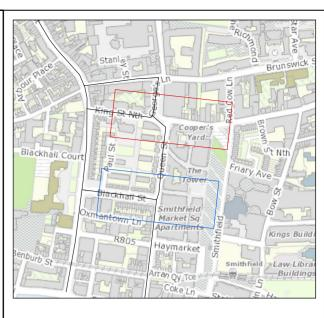
Drawing File Name
BCIDE-JAC-ENV_TT-0005_XX_00-DR-GG-0523
Sheet Number
23 of 25











Blanchardstown to City Centre Core Bus Corridor Scheme

A) R804 King Street North / George's Lane / R804 Queen Street

B) Queen Street / Blackhall Street

This drawing is not to be used in whole or in part other than for the intended purpose and project as defined on this drawing. Contains Irish Public Sector Data licensed under a Creative Commons Attribution 4.0 International (CCBY4.0) licence



B) QUEEN STREET / BLACKHALL STREET

Ø
Project
Ireland 2040
Building Ireland's
Future

Rev	Date	Drn	Chk'd	App'd	Description	С
M01	May 2022	LF	GM	SMcG	ISSUE FOR PHASE 4 : PLANNING]
						l
						l
						6
						L
						P

NTA						
Údarás Náisiúnta Iompair National Transport Authority						
e 23/05/2022	Scale @ A3 1:600	D				

23/05/2022

Jacobs ARUP SYSTIA

Drawn LF Checked GM BUSCONNECTS DUBLIN
CORE BUS CORRIDORS INFRASTRUCTURE WORKS

Blanchardstown to City Centre Core Bus Corridor Scheme Figure 6.6 Aerial Views of Key Junctions

Drawing File Name
BCIDE-JAC-ENV_TT-0005_XX_00-DR-GG-0524
Sheet Number
24 of 25

© Ordnance Survey Ireland Government of Ireland. All rights reserved. Licence Number 2022/OSi_NMA_180 National Transport Authority **Hendrick Street** Street Queen



Legend

Blanchardstown to City Centre Core Bus Corridor Scheme

A) Queen St / Hendrick Street

B) Queen Street / Benburb Street / Arran Quay Terrace

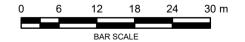
A) QUEEN ST / HENDRICK STREET

© Ordnance Survey Ireland Government of Ireland. All rights reserved. Licence Number 2021/OSi_NMA_180 National Transport Authority





This drawing is not to be used in whole or in part other than for the intended purpose and project as defined on this drawing. Contains Irish Public Sector Data licensed under a Creative Commons Attribution 4.0 International (CCBY4.0) licence



B) QUEEN STREET / BENBURB STREET / ARRAN QUAY TERRACE

Q
Project
Ireland 2040
Building Ireland's
Future

Rev	Date	Drn	Chk'd	App'd	Description	С
M01	May 2022	LF	GM	SMcG	ISSUE FOR PHASE 4 : PLANNING]
						l
						l
						Б
						F
		_		_		4.

Údarás Náis National Tran	Ja ARUP		
	CI- @ A2	Drawn	7
3/05/2022	Scale @ A3 1:600	LF	ľ

23/05/2022

acobs SYSTIA


Checked Approved SMcG Drawn LF


BUSCONNECTS DUBLIN
CORE BUS CORRIDORS INFRASTRUCTURE WORKS

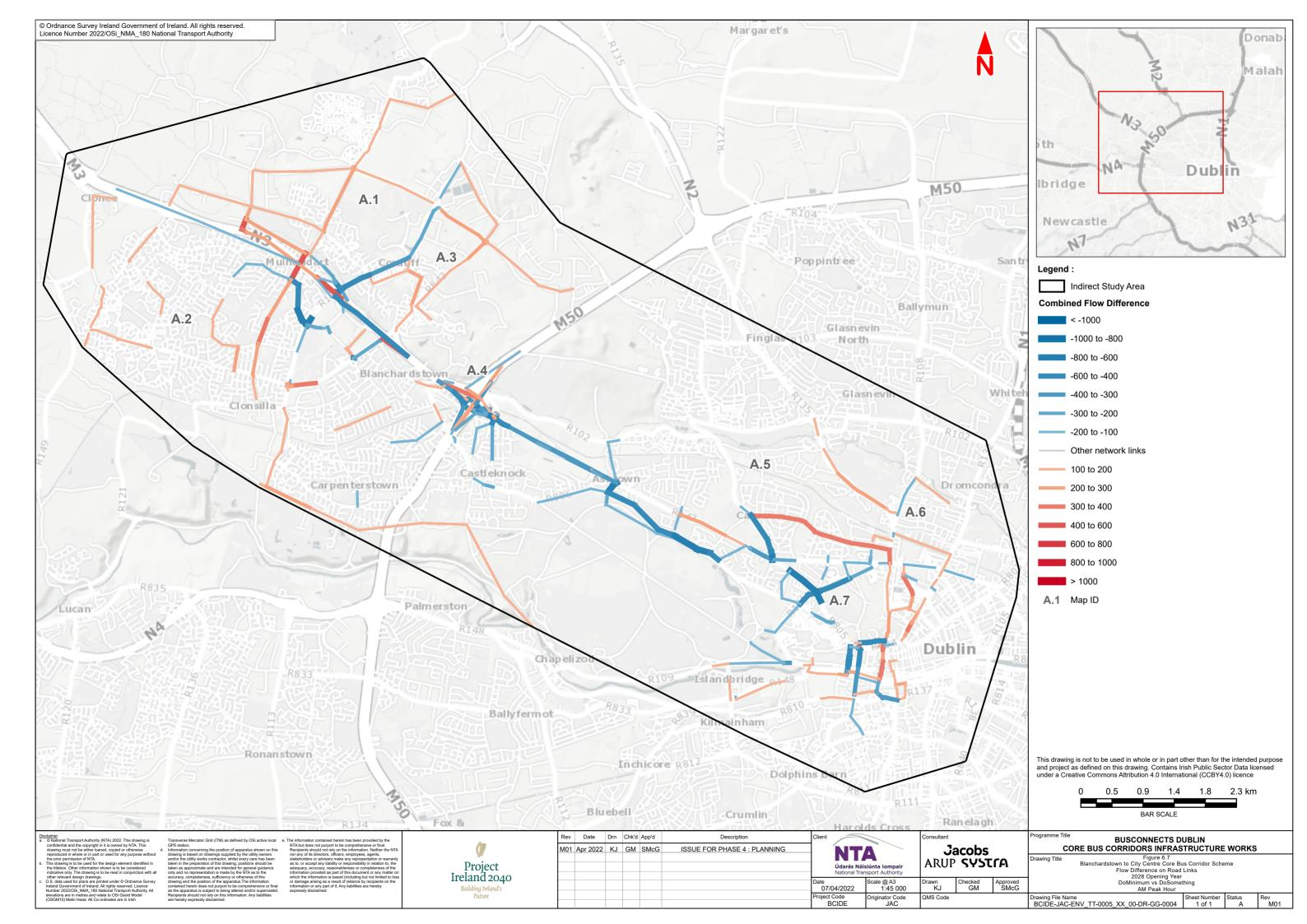
Blanchardstown to City Centre Core Bus Corridor Scheme Figure 6.6 Aerial Views of Key Junctions

Drawing File Name
BCIDE-JAC-ENV_TT-0005_XX_00-DR-GG-0525
Sheet Number
25 of 25


6.7
Flow Difference on Road
Links 2028 Opening Year
DoMinimum vs DoSomething
AM Peak Hour




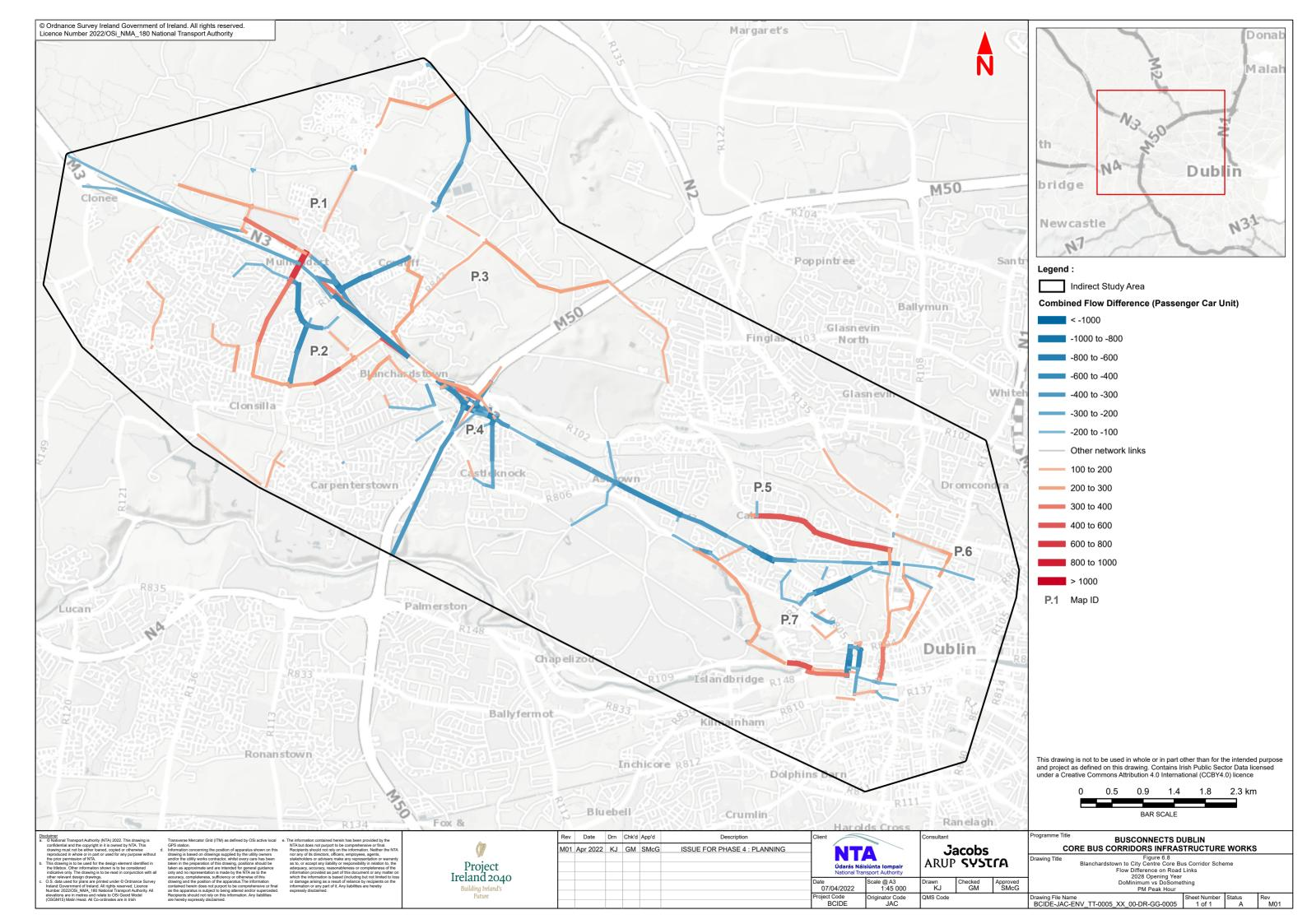




6.8
Flow Difference on Road
Links 2028 Opening Year
DoMinimum vs DoSomething
PM Peak Hour




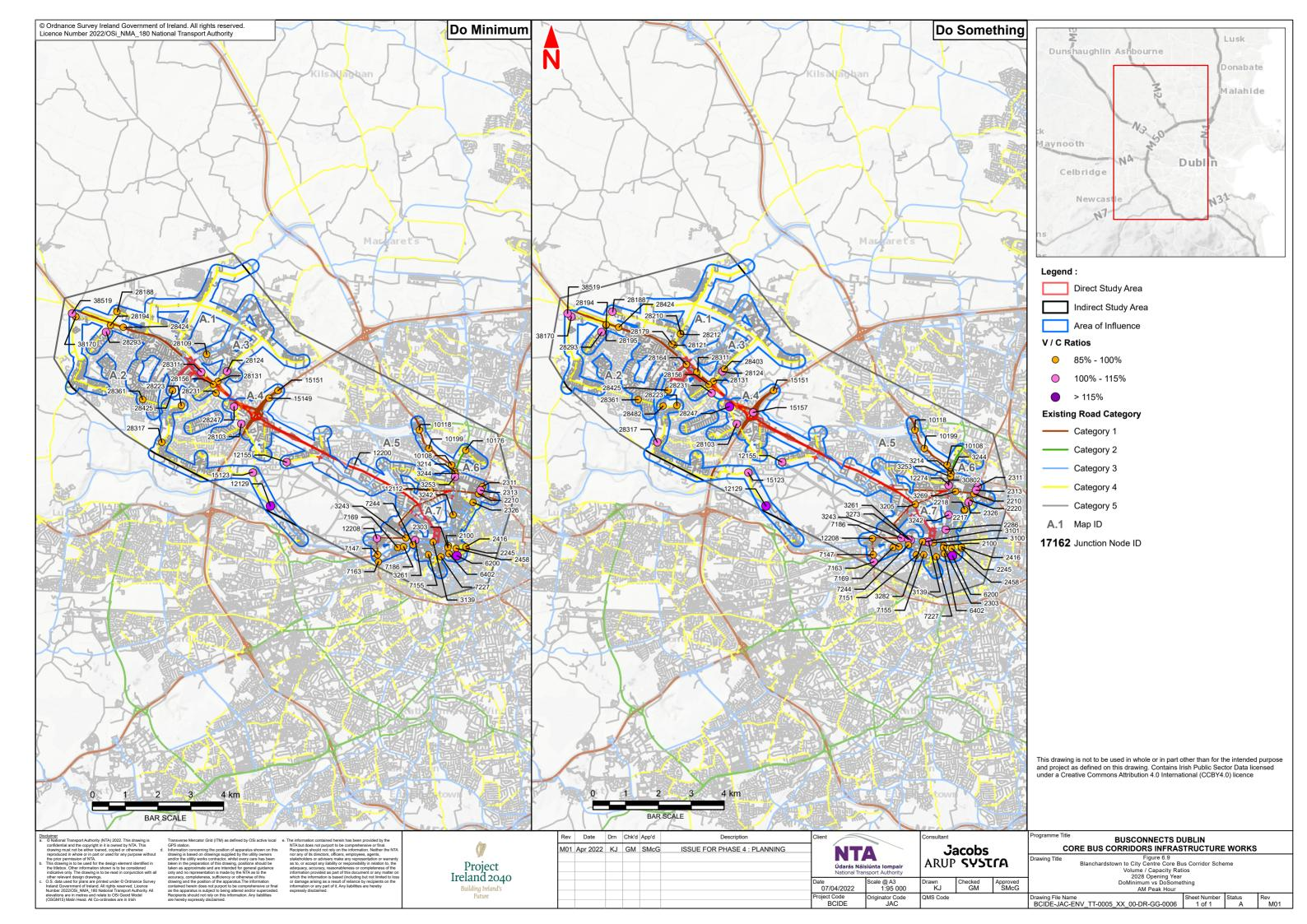




6.9
Volume/Capacity Ratios 2028
Opening Year DoMinimum vs
DoSomething AM Peak Hour




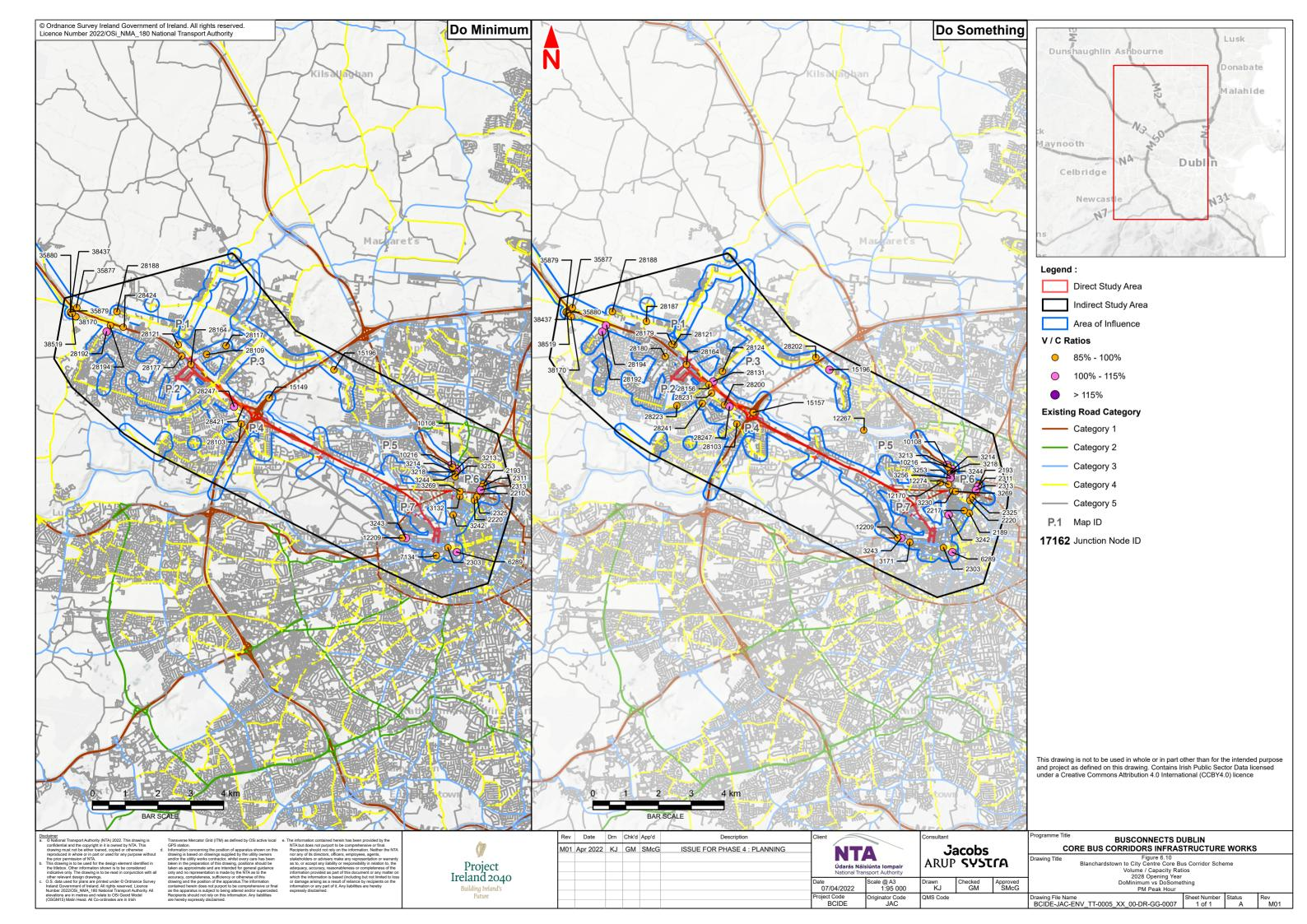





6.10 Volume/Capacity Ratios 2028 Opening Year DoMinimum vs DoSomething PM Peak Hour



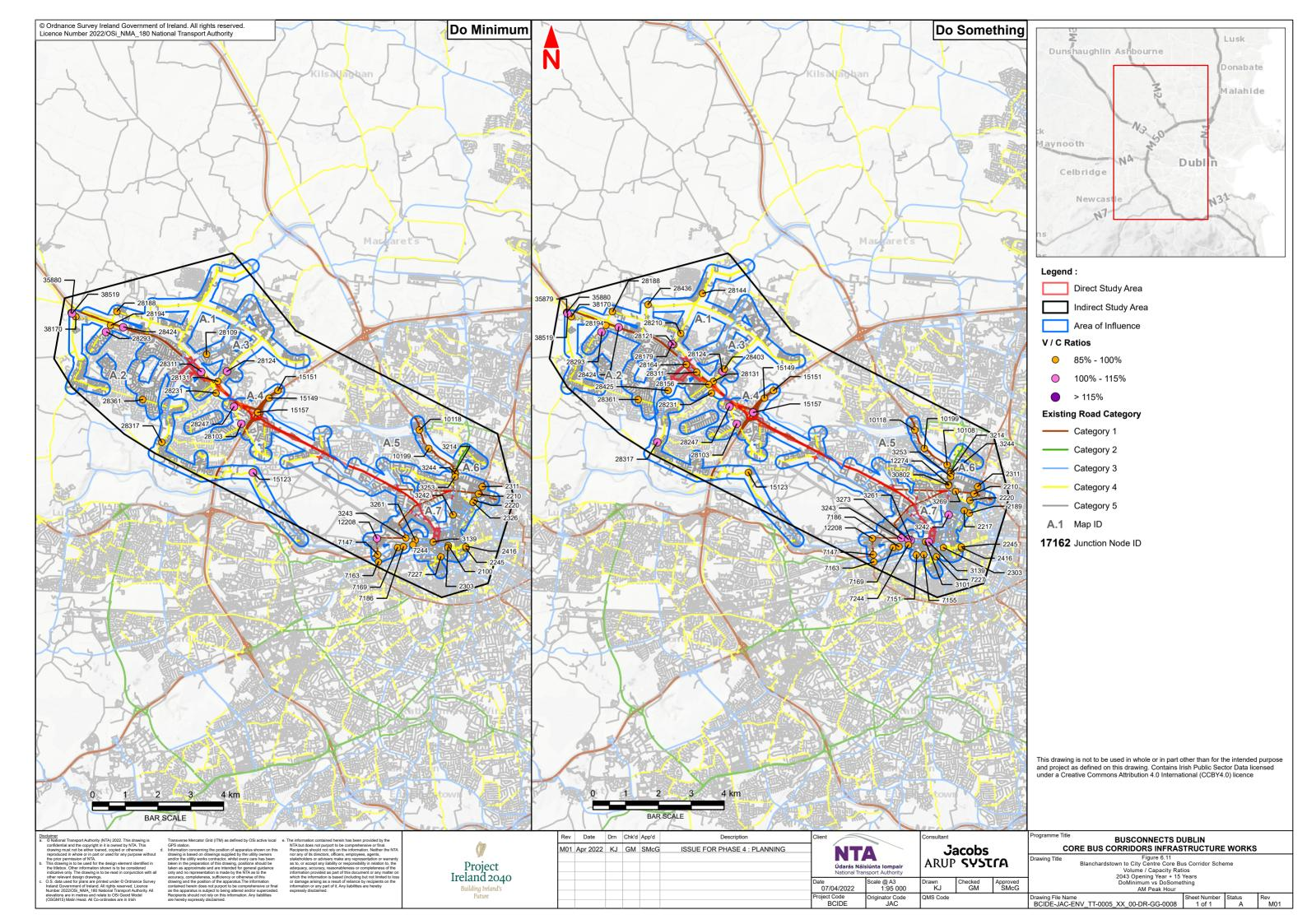




6.11 Volume/Capacity Ratios 2043 Opening Year + 15 Years DoMinimum vs DoSomething AM Peak Hour







6.12 Volume/Capacity Ratios 2043 Opening Year + 15 Years DoMinimum vs DoSomething PM Peak Hour

